Datashare 46: Outcrop-based reservoir characterization of a kilometer-scale sand-injectite complex

Anthony Scott, Andrew Hurst, and Mario Vigorito

AAPG Bulletin, v. 97, no. 2 (February 2013), pp. 309-343

Copyright ©2013. The American Association of Petroleum Geologists. All rights reserved.

APPENDICES

The workflow of outcrop and petrographic data is shown in Appendix 1. The methods of outcrop, permeability, and petrographic data acquisition were similar for all studied outcrop localities and samples throughout the Panoche giant injection complex (PGIC). This ensured consistency throughout the study. The Appendices are divided into (1) outcrop data and sample location (Appendices 2-10); (2) N/G and the proportion of dikes, sills, and extrudites (Appendices 11–12); and (3) methodology of petrographic and permeability data acquisition (Appendices 13-16). The permeability data were then used to construct maps (Figures 12, 16). Some unconsolidated high-permeability samples were broken and fractured in transit from the Panoche Hills, California, to Aberdeen, Scotland. Thus, not all samples collected from outcrop were used in the construction of these maps, and this sometimes resulted with an irregular data distribution.

Appendices 2–10: Outcrop Data and Sample Location

The PGIC consists of a northern area, a transitional area, and a southern area (Appendix 2). Logged sections (Appendix 3) were measured in Canyons (Appendices 4–10) from across the PGIC from the remobilized parent sandstone units to the sandstone intrusions and to the sandstone extrudites. This was to identify the stratigraphic intervals and the intrusive elements. From this, estimates of N/G and its distribution and the proportion of parent units, dikes, sills, and extrudites were made (Appendices 11–12).

Samples of remobilized sandstone and sandstone intrusion were collected along the logged sections (Appendix 3). They were collected from No Name Canyon (NoC, Appendix 4), Marca Canyon (Mc, Appendix 5), Capita Canyon (Ca, Appendix 6), Rossetta Canyon (Ro, Appendix 7), Dosados Canyon (Do, Appendix 6), Escapardo Canyon (Es, Appendix 9), Right Angle Canyon (RA), West Tumey (WT, Appendix 10), south of West Tumey (SofWT), and Tumey Gulch.

Type localities with excellent exposure of the intrusive elements were then selected for detailed outcrop and microtextural studies. These include the multilayer sandstone sills in Mc (Figure 5E), the stepped sandstone sill in Es (Figure 5B), the stepped sandstone sill in NoC (Figure 5C), the low-angle sandstone dike in Do (Figure 18B), and the high-angle sandstone dikes in Ca (Figures 4A, 16A) and NoC (Figure 5C).

Appendices 11–12: Net to Gross and the Proportion of Dikes, Sills, and Extrudites

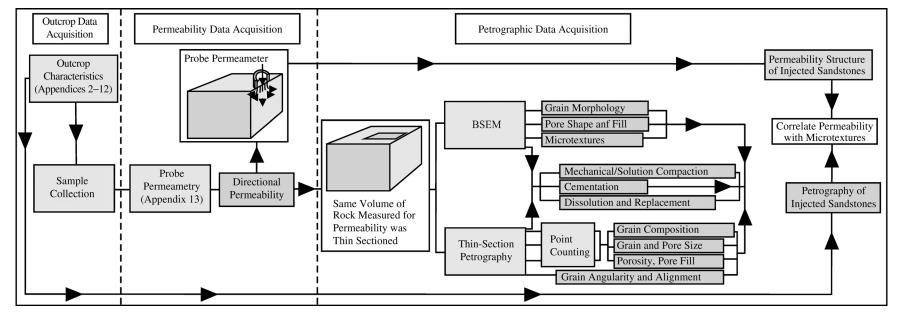
The calculated proportion of parent units, dikes, sills, and extrudites is shown in Appendix 11. Estimates of the net-to-gross (N/G) and abundance of high-angle dikes were made using image-analysis software (SigmaScan[®] Pro 5.0, trademark of Systat Software). The significance of high-angle dikes on N/G in mudstone was estimated by creating 150-m (492-ft)–thick by 150-m (492-ft)–wide blocks from outcrop in Moreno Gulch and Rossetta Canyon. Examples of scanned outcrop images from which N/G is calculated are shown in Appendix 12.

Appendices 13–16: Petrographic and Permeability Data Acquisition

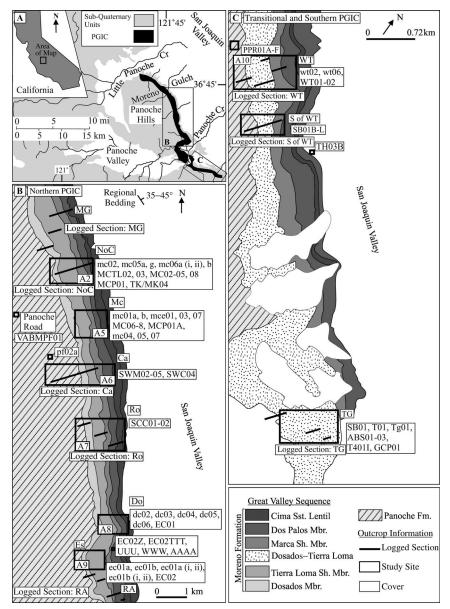
A probe permeameter consists of an annulus (the probe) through which gas (nitrogen) is injected into porous media (samples) (Appendix 13; Halvorsen and Hurst, 1990; Hurst et al., 1995). Leakage between the annulus and porous media was avoided by placing a ring of compressible impermeable rubber around the probe tip. Gas-flow rate is measured when steady-state conditions are reached and the gas-pressure drop between injection and background pressures is recorded. Gasflow rate is transformed into permeability using the empirically derived relationship between probe-permeameter flow rate and Hassler-sleeve permeability on a set of standardized core plugs (Sutherland et al., 1993). Good to excellent correlations exist between the probe permeameter at different gas-flow rates (i.e., $r^2 = 0.91$, 2 cc min⁻¹ [0.12 in.³ min⁻¹]; 0.94, 20 cc min^{-1} [1.22 in.³ min⁻¹]; 0.72, 200 cc min⁻¹ [12.2 in.³ min⁻¹]; 0.98, 2000 cc min⁻¹ [122.0 in.³ min⁻¹]) and the Hassler-sleeve measurements.

All samples were cut with a rock saw to provide flat surfaces to avoid compromising the probe seal contact (Hurst and Goggin, 1995). This is because the probe-permeameter response is sensitive to sample fluid saturation and surface irregularities (Hurst and Rosvoll, 1991; Hurst et al., 1995). Care was taken not to introduce rock flour into the pores during cutting because this can create artifacts in the flow characteristics. Two repeat measurements were made at each sample point to assess and ensure precision. The application force of the probe tip on the sample was kept constant and was sufficiently large to avoid gas-flow leakage. The probe position was recorded so that an appropriate sample was available for thinsection production (Antonellini and Aydin, 1994). Measurements were made both parallel and perpendicular to the sample surfaces so that permeability anisotropy was assessed. For each sample, the appropriate gas-flow rate was selected by experimentation. Low-permeability samples (0–500 md) were measured using low gas-flow rates (2–20 cc min⁻¹ [0.12–1.22 in.³ min⁻¹]), whereas high-permeability samples (500–>1000 md) were measured at high gas-flow rates (200–2000 cc min⁻¹ [12.2–122.0 in.³ min⁻¹). A steady-state gas-flow rate was ensured before each measurement was recorded.

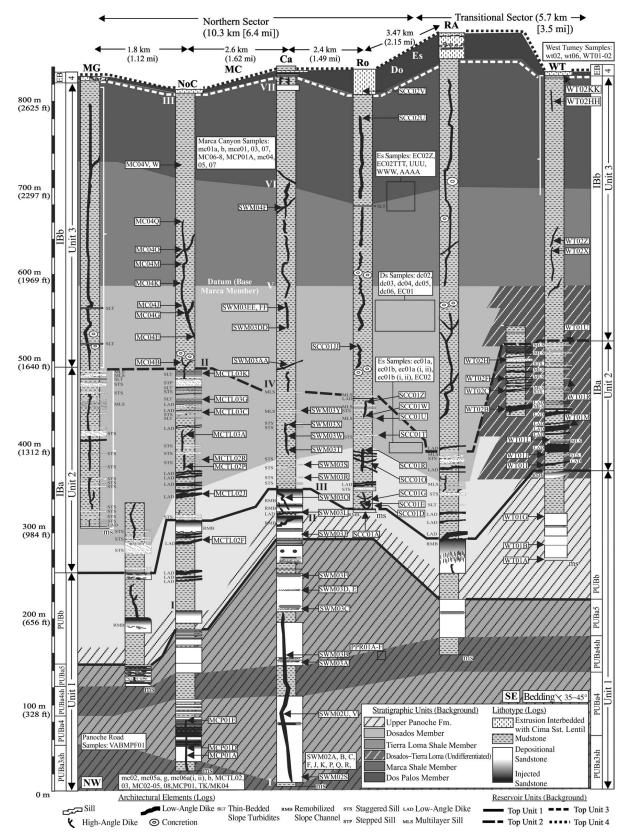
The petrographic and permeability data acquired from these analyses of samples collected from outcrop are synthesized in tables in Appendices 14, 15, and 16. The tables are subdivided into outcrop, petrographic, and permeability data.



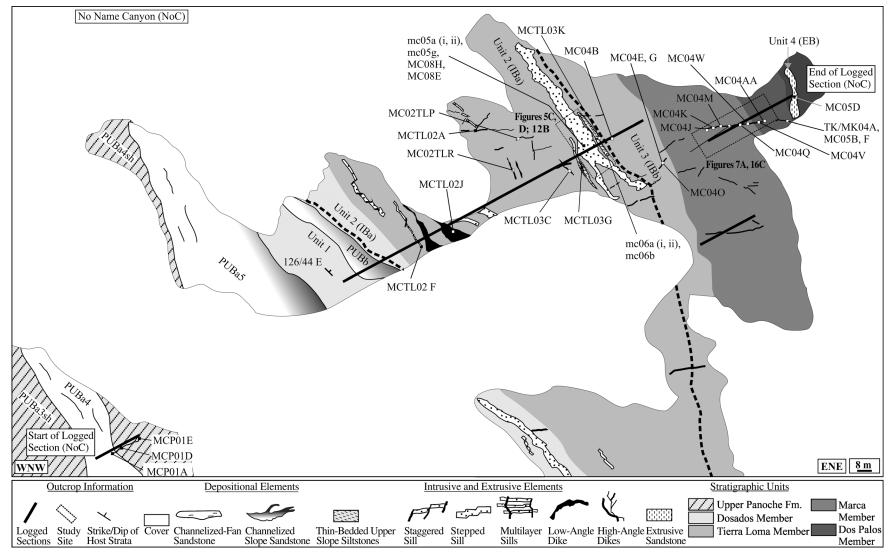
Appendix 1. Workflow from outcrop to permeability and petrographic data acquisition. BSEM = backscattered-electron microscopy.



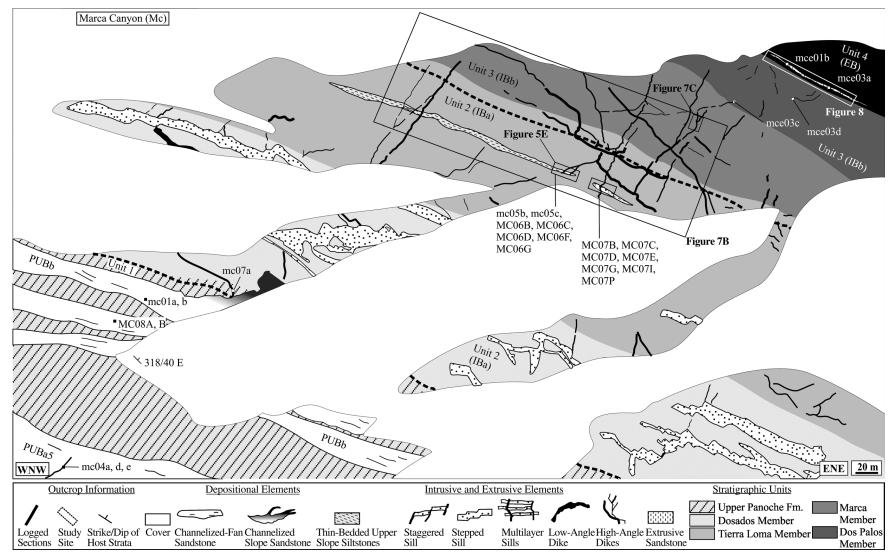
Appendix 2. Overview map of the Panoche giant injectite complex (PGIC) (A) composed of a northern area (B) and a transitional and southern area (C). Panel A was compiled and modified from Nilsen and Dibblee (1981). Geologic maps (B, C) are from Bartow (1996). Sample locations are superimposed on Google Earth images. Logged sections were measured from the parent sandstone bodies through the sand-injectite complex and to the sandstone extrudites. Samples of remobilized sandstone and sandstone intrusions were collected from across the PGIC. Type outcrop localities with excellent exposure of intrusive elements were then chosen for more detailed outcrop studies. Intensive sampling of the sandstone intrusions was conducted in these type outcrop localities. Samples of sandstone intrusion with and without (i.e., structureless) sedimentary structures were collected for permeability and petrographic analyses; geographic, spatial, and stratigraphic data were recorded. Study areas in the northern PGIC include Moreno Gulch (MG), No Name Canyon (NoC, A2.2), Marca Canyon (Mc, A2.3), Capita Canyon (Ca, A2.4), Rossetta Canyon (Ro, A2.5), Dosados Canyon (Do, A2.6), and Escapardo Canyon (Es, A2.7). The PGIC is composed of a transitional area that begins in Right Angle Canyon (RA). Study areas are in the transitional area, the main study areas were West Tumey (WT, A2.8) and south of WT (SofWT). The main study area in the southern PGIC was Tumey Gulch (TG, A2.9). Logged sections are through the northern, transitional, and southern PGIC. Logged sections display the sample location within the PGIC and the stratigraphic locations of the study areas. Locations of logged sections are marked in Appendix 2B and C. Mbr = Member; Fm = Formation; Sh = Shale; Cr = Creek; Sst = Sandstone.



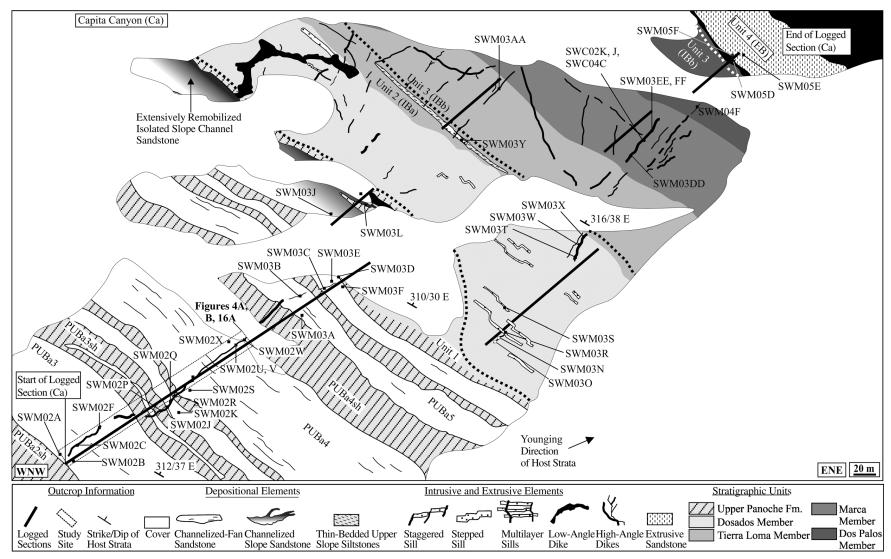
Appendix 3. Logged sections displaying the architecture, stratigraphy, and thickness of the Panoche giant injectite complex. The stratigraphic locations of the type outcrop localities and sandstone samples are located. MG = Moreno Gulch; NoC = No Name Canyon; Mc = Marca Canyon; Ca = Capita Canyon; Ro = Rossetta Canyon; Do = Dosados Canyon; Es = Escapardo Canyon; RA = Right Angle Canyon; WT = West Tumey; PUB = parent unit belt; IB = intrusive belt; EB = extrusive belt; Fm = Formation.



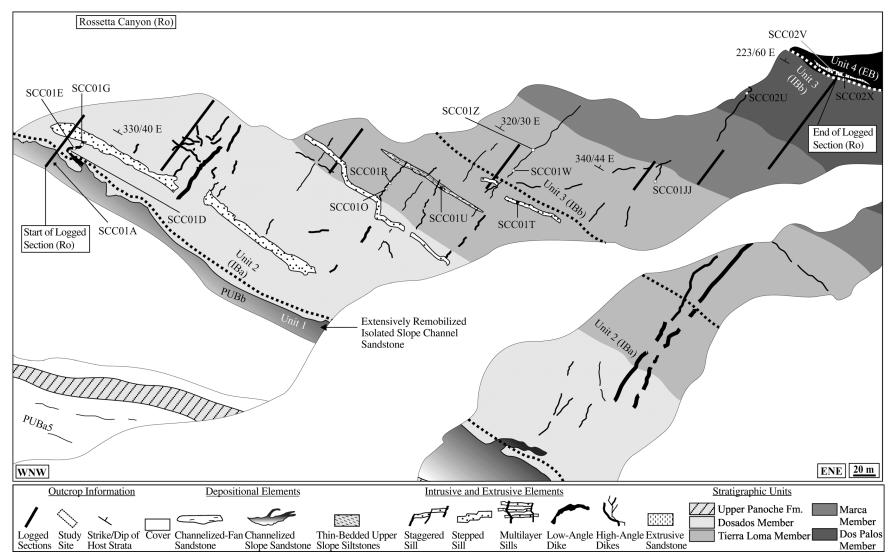
Appendix 4. Overview map of No Name Canyon (NoC) displaying the location of the outcrop study areas, sample locations, and transects of the logged sections. More detailed outcrop studies were conducted on the stepped sill (Figure 5C) and the high-angle dike (Figure 7A). Sampling along and across the intrusive elements allowed permeability maps of the sill (Figure 12A) and high-angle sandstone dike (Figure 16C) to be constructed. See Appendix 2 for the location of No Name Canyon within the northern Panoche giant injectite complex. The figure was traced from Google Earth. Unit 1, depositional sandstones act as parent beds that source the overlying intrusive complex (unit 2); unit 2, the intrusive network: a lower sandstone sill-dominated interval and an upper interval dominated by high-angle dikes; unit 3, the extrusive complex of sand extrudites and carbonate cold-seep communities. Contacts between units 1 and 2 and 2 and 3 are shown as red and green dashed lines, respectively. The contacts between the lower and upper intervals of unit 2 are shown as black dashed lines. PUB = parent unit belt; IB = intrusive belt; EB = extrusive belt; Fm = Formation.



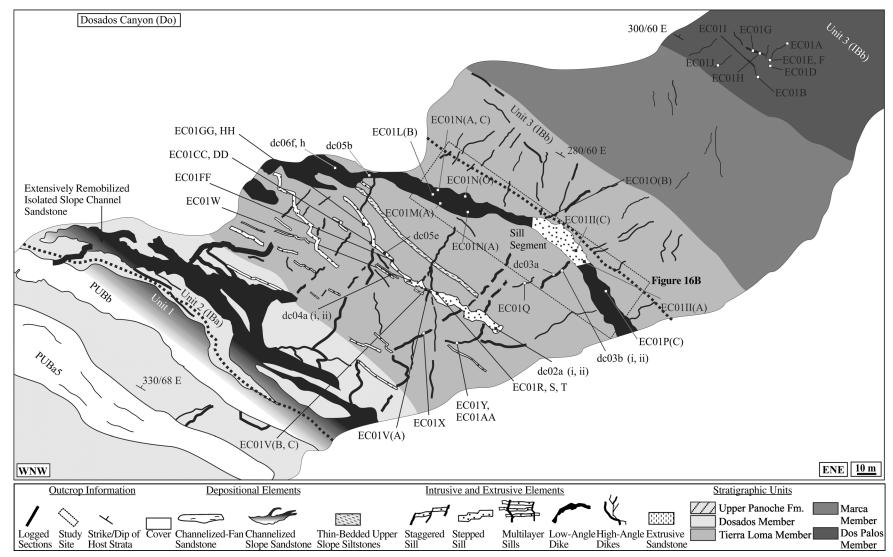
Appendix 5. Overview map of Marca Canyon (Mc) displaying the location of the outcrop study areas and sample locations. More detailed outcrop studies were conducted on the multilayer sandstone sills (Figure 5E). Sampling along and across the multilayer sandstone sills allowed permeability maps to be constructed (Figure 12C). See Appendix 2 for the location of Marca Canyon within the northern Panoche giant injectite complex. The figure was traced from Google Earth. PUB = parent unit belt; IB = intrusive belt; EB = extrusive belt; Fm = Formation.



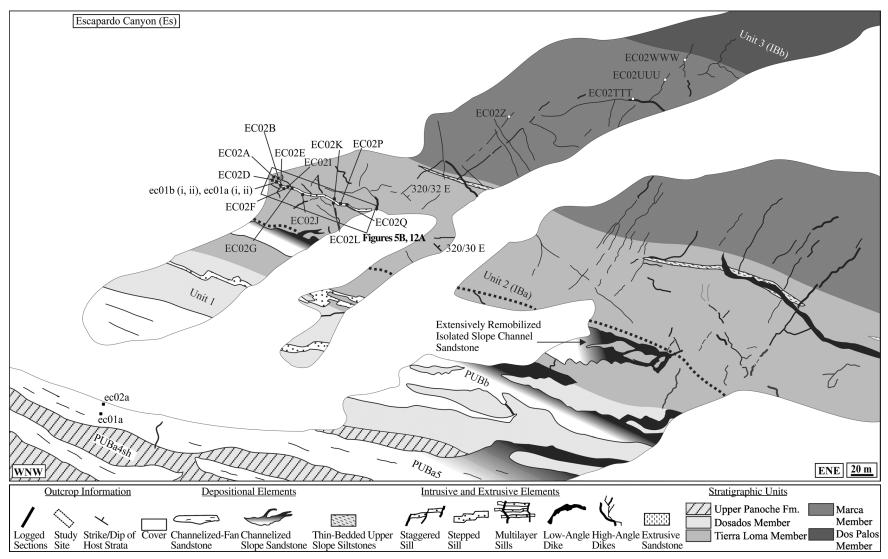
Appendix 6. Overview map of Capita Canyon (Ca) displaying the location of the outcrop study areas, sample locations, and transects of the logged sections. More detailed outcrop studies were conducted on the high-angle dike (Figure 4A). Sampling along the high-angle sandstone dike allowed a permeability map to be constructed (Figure 16A). See Appendix 2 for the location of Capita Canyon within the northern Panoche giant injectite complex. The figure was traced from Google Earth. PUB = parent unit belt; IB = intrusive belt; EB = extrusive belt; Fm = Formation.



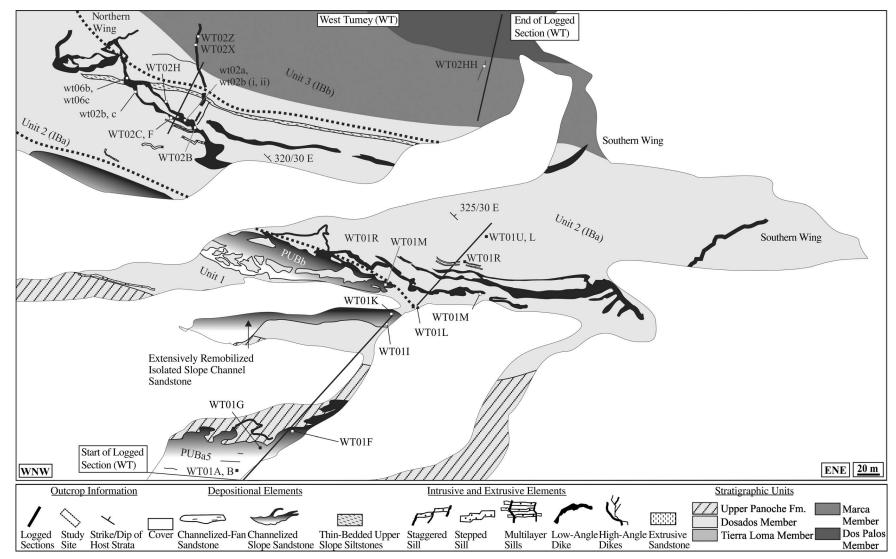
Appendix 7. Overview map of the informally named Rossetta Canyon (Ro) displaying the location of the outcrop study areas, sample locations, and transects of the logged sections. See Appendix 2 for the location of Rossetta Canyon within the northern Panoche giant injectite complex. The figure was traced from Google Earth. PUB = parent unit belt; IB = intrusive belt; EB = extrusive belt; Fm = Formation.



Appendix 8. Overview map of Dosados Canyon (Do) displaying the location of the outcrop study areas and sample locations. A detailed outcrop study was conducted on the low-angle sandstone dike (Figure 16B). Sampling along and across the low-angle sandstone dike allowed a permeability map to be constructed. See Appendix 2 for the location of Dosados Canyon within the northern Panoche giant injectite complex. The figure was traced from Google Earth. PUB = parent unit belt; IB = intrusive belt; Fm = Formation.



Appendix 9. Overview map of Escapardo Canyon (Es) displaying the location of the outcrop study areas and sample locations. A detailed outcrop study was conducted on the stepped sill (Figure 5B). Sampling along and across the stepped sandstone sill allowed a permeability map to be constructed (Figure 12A). See Appendix 2 for the location of Escapardo Canyon within the northern Panoche giant injectite complex. The figure was traced from Google Earth. PUB = parent unit belt; IB = intrusive belt; Fm = Formation.



Appendix 10. Overview map of West Tumey (WT) displaying the location of the outcrop study areas, sample locations, and transects of the logged sections. Sampling was conducted from the parent sandstone bodies through the sand-injectite complex to the sandstone extrudites. See Appendix 2 for the location of West Tumey within the transitional Panoche giant injectite complex. The figure was traced from Google Earth. PUB = parent unit belt; IB = intrusive belt; Fm = Formation.

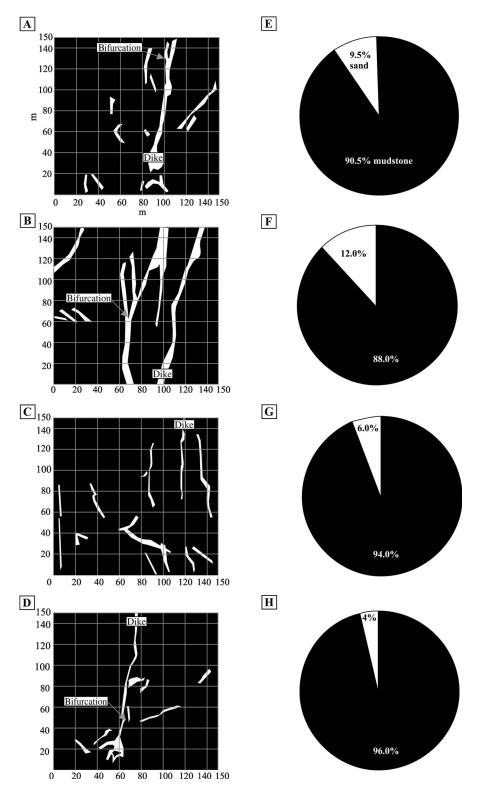
	Reservoir	Unit Characteristics	5**	Pi	roportion of Dep	ositional, Remo	bilized, and Inj	ected Elements	t
Unit	Location	Thickness (m)	N/G ratios	Undep	RePU	Ss	LAD	Ex	Md
1	MG	>80	23,4	0,9	22,5	0,0	0,0	0,0	76,6
	NoC	>187	25,2	0,0	13,3	0,0	11,9	0,0	74,8
	Ca	>349	89,2	0,0	86,8	0,0	2,3	0,0	10,8
	Ro	>7	100	0,0	100	0,0	0,0	0,0	0
	RA	>137	57,6	0,3	43,6	0,0	13,7	0,0	42,4
	WT	>100	NA	NA	NA	NA	NA	NA	NA
2	MG	290	19,1	0,0	0,0	18,5	0,3	0,0	81,1
	NoC	283	25,5	4,7	0,0	9,7	11,0	0,0	74,5
	Ca	138	3,9	0,0	0,0	3,9	0	0,0	96,1
	Ro	121	13,2	0,7	0,0	8,6	4,5	0,0	86,2
	RA	109	29,6	0,0	0,0	30,2	0	0,0	69,8
	WT	131	23,4	0,1	0	6,7	16,5	0	76,6
3	MG	328	5,4	0,3	0,0	0,0	0,0	0,0	99,7
	NoC	311	0,03	0,03	0,0	0,0	0,0	0,0	99,9
	Ca	332	4,05	3,9	0,0	0,0	1,0	0,0	95,9
	Ro	353	0,27	0,3	0,0	0,0	1,1	0,0	99,7
	RA	441	0,2	0,0	0,0	0,0	0,6	0,0	98,9
	WT	312	0	0	0	0	0	0	100
4	MG	10	100,0	0,0	0,0	0,0	0,0	100,0	0
	NoC	10	100,0	0,0	0,0	0,0	0,0	100,0	0
	Ca	17	100,0	0,0	0,0	0,0	0,0	100,0	0
	Ro	31	100,0	0,0	0,0	0,0	0,0	100,0	0
	RA	35	100,0	0,0	0,0	0,0	0,0	100,0	0
	WT		100,0	0,0	0,0	0,0	0,0	100,0	0

Appendix 11. Net-to-Gross Ratios and Proportion of Unremobilized Depositional Units, Remobilized Parent Sandstone Units, Sandstone Sills, Low-Angle Dikes, Sandstone Extrudites, and Host-Rock Mudstones in Units 1 to 4 in the Northern and Transitional Panoche Giant Injectite Complex*

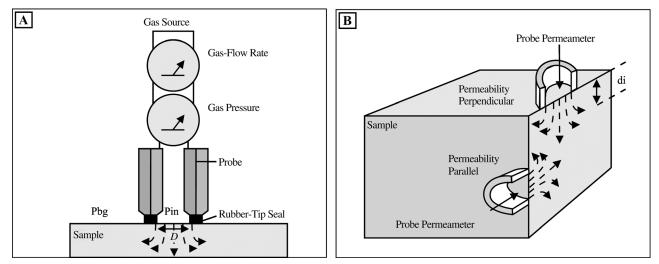
*Note that logged sections captured unremobilized depositional and remobilized units, low-angle dikes, and sills. High-angle dikes are not included in these values because of difficulties in capturing them with conventional logging techniques. Unit 1 thicknesses are minimum values because logged sections did not transect the entire unit.

**MG = Moreno Gulch; NoC = No Name Canyon; Ca = Capita Canyon; Ro = Rosseta Canyon; RA = Right Angle Canyon; WT = West Tumey; N/G = net to gross; NA = not applicable.

[†]Undep = unremobilized depositional units; RePU = remobilized parent sandstone units; Ss = sandstone sills; LAD = low-angle dikes; Ex = sandstone extrudites; Md = host-rock mudstones.



Appendix 12. Scanned images (A, B, C, D) of mudstone intervals dominated by high-angle sandstone dikes in units 2 and 3. Scanned images are composed of mudstone (black) and sandstone (white). From these images, net-to-gross (N/G) values (E, F, G, H) were calculated using the image analysis software SigmaScan[®] Pro 5.0 (trademark of Systat Software). Each scan image is 150 m (492 ft) thick by 150 m (492 ft) wide to ensure comparable N/G values. A scanned image of high-angle sandstone dikes in the Tierra Loma Shale Member (unit 2) in Moreno Gulch (A) has a calculated N/G ratio of 9.5% sand (E). High-angle dikes in the Marca Shale Member (unit 3) in Moreno Gulch (B) have a calculated N/G ratio of 12.0% (F). High-angle dikes in the Tierra Loma Shale Member (unit 2) in Rossetta Canyon (C) have an N/G ratio of 6.0% (G). High-angle dikes in the Marca Shale Member (unit 3) in Rossetta Canyon (D) have a calculated N/G ratio of 4.0% (H).



Appendix 13. Procedure for probe-permeametry analysis. (A) Schematic representation of the probe permeameter. D = internal diameter of probe tip. Permeability is estimated at steady-state conditions by measuring the gas-flow rate and the gas-pressure drop between the injection (Pin) and background pressures (Pbg). The figure was compiled and modified from Hurst and Goggin (1995). (B) Experimental setup for measuring the permeability perpendicular and parallel to the sample. Depth of gas injection from the tip of the probe permeameter into the rock (di).

							Peti	rogra	aphic	Chara	octeris	tics of	Samples**		Pern		ty Cha Sampl	aracteri les [†]	istics			
Sample	Location	Member	Unit	Element	Internal Structure	Q	L	F	Pl	Mi	G	сс	QC	Mm	Md	Grain Size Ø (mm)	Petrographic	<i>k</i> _{h1}	<i>k</i> _{h2}	<i>k</i> _{v1}	k _{v2}	<i>k</i> a
MC06G	Marca Canyon	Tierra Loma Member	2	MLS	Structureless	26.5	9.5	30.5	5	0	2	7.5	0		05	13 0.186	s-s to m-s-s, Tgp to Mgp, Pgs to Mgs, G-S-M	-	-	-	-	-
mc05c	Marca Canyon	Tierra Loma Member	2	MLS	Clay laminae	30.5	4.5	18.5	4.5	0.5	1.5	0	0		7 26	8 0.263	s-s to v-f-s-s, Md and Mm, Tgp, and Pgs	-	-	-	-	-
mc05b	Marca Canyon	Tierra Loma Member	2	MLS	Laminae	18	7	13	7.5	8.5	7.5	1	3		0 16.5	3.5 0.137	s-s to v-f-s-s, Md, Tgp, and Pgs	5	5	9	7	7
MC07B	Marca Canyon	Tierra Loma Member	2	MLS	Structureless	30	15	19.5	13	0	1	0	0		5 13	3.5 0.149	s-s to f-s-s, Md, Tgp, and Mgs	34	36	75	85	58
MC07C	Marca Canyon	Tierra Loma Member	2	MLS	Structureless	22.5	20	21	11	0	0.5	0	0		6 9.5	9.5 0.170	s-s to f-s-s, Tgp, Mgs, and HGA	135	137	96	100	117
MC07E	Marca Canyon	Tierra Loma Member	2	MLS	Structureless	24	15	21	8	8	1.5	0	0	9.	5 15.5	5.5 0.153	s-s to m-s-s, Md and Mm, Tgp, and Pgs	12	11	10	9	11
MC07I	Marca Canyon	Tierra Loma Member	2	MLS	Structureless	23.5	5.5	22	14.5	0.5	0	0	0	17.	5 14.5	2 0.157	s-s to m-s-s, Md and Mm, Tgp, Pgs, and HGA	7	7	22	21	14
MC06B	Marca Canyon	Tierra Loma Member	2	MLS	Structureless	27.5	9	23.5	7.5	0	1	0	0	1	6 7.5	7 0.157	' s-s to v-f-s-s, Tgp, and Pgs	187	186	202	209	196
MC06D	Marca Canyon	Tierra Loma Member	2	MLS	Structureless	31.5	12	26.5	7.5	0	2	0	0	7.	5 10	2.5 0.163	s-s to v-f-s-s, Tgp, and Pgs	14	14	13	13	14
MC06F	Marca Canyon	Tierra Loma Member	2	MLS	Structureless	43	6.5	25.5	11	5	1	4.5	0		0 3	0.5 0.165	f-s-s to m-s-s, Pgs, HGA	36	36	22	27	30
T01L	Tumey Gulch	Dosados Member	2	MLS	Structureless	31.5	12	30	4.5	0	0	0	0	1	74	1 0.202	s-s to v-f-s-s, Md, Mm, Tgp, and Pgs	14	14	-	-	14
SCC01U	South Capita	Tierra Loma Member	2	MLS	Structureless	22	5.5	29	10	Mi	2	0	0	8.	5 14.5	7.5 0.152	s-s to f-s-s, Md, Tgp, and Pgs	145	144	-	-	145
WT01R	West Tumey	Dosados Member	2	MLS	Stratified	28	11	20	8	0	0.5	0	0	14.	5 17.5	0.5 0.158	s-s to v-f-s-s, Md and Mm, Tgp, Pgs, G-S-M, and HGA	10	10	6	5	8
MC07P	Marca Canyon	Tierra Loma Member	2	MLS	Structureless	-	-	-	-	-	-	-	-				· _	95	95	111	106	102
MC07D	Marca Canyon	Tierra Loma Member	2	MLS	Structureless	-	-	-	-	-	-	-	-					-	-	44	54	48

Appendix 14. Location, Element, Internal Sedimentary Structures, Mineralogy, Petrographic Description, and Permeability (md) of Samples from the Panoche Giant Injectite Complex

MC07G	Marca Canyon	Tierra Loma Member	2	MLS	Structureless	-			-	-			-	7	6	23	22	14
SWM05D	Capita Canyon	Dos Palos Member	3	MLS	Structureless	-			-	-			s-s to v-f-s-s, Mgp, and Pgs	150	151	-	-	151
SWM03Y	Capita Canyon	Tierra Loma Member	2	MLS	Mud clast breccias	-			-	-			–	197	197	168	167	182
WT01U	West Tumey	Dosados Member	2	MLS	Structureless	-			-	-			-	110	105	87	86	97
WT01L	West Tumey	Dosados Member	2	MLS	Laminae	-			-	-			-	-	-	89	86	88
MCTL03G	No Name Canyon	Tierra Loma Member	2	MLS	Mud clast breccias	-			-	-			s-s to m-s-s, Md, Mm, Tgp, and Pgs	1	1	1	1	1
MC06C	Marca Canyon	Tierra Loma Member	2	MLS	Structureless	-			-	-			-	76	72	139	139	107
	canyon									Med	n (%) ian (%) EV* (%)	4.9 3.5 3.9 0.79			Med	n (md lian (m EV* (m	nd)	70 53 64 0.91
dc02a (i)	Dosados Canyon	Tierra Loma Member	2	STS	Laminae	46.5	11 20.5	4 1.5 0	2	12.5	0 10.5	3.5 0.112	f-s-s to m-s-s, Md, Mgp, Pgs, HGA, and G-S-M	-	-	-	-	-
EC01FF	Dosados Canyon	Tierra Loma Member	2	STS	Structureless	30	11 19	6 1.5 2.5	0	0	9 12.5	8.5 0.164	s-s to m-s-s, Md, Tgp, and Mgs	53	53	59	60	56
EC01W	Dosados Canyon	Tierra Loma Member	2	STS	Structureless	22.5	6 26.5	10 1 2.5	0	0	17.5 12	2 0.136	f-s-s to m-s-s, Md, Mm, Tgp, and Mgs, and HGA	8	8	-	-	8
EC01T	Dosados Canyon	Tierra Loma Member	2	STS	Structureless	27	16 23.5	8.5 2.5 2	0	0	5.5 5	10 0.143	s-s to f-s-s, Md, Tgp to Mgp, and Mgs	114	118	93	93	105
EC01R	Dosados Canyon	Tierra Loma Member	2	STS	Structureless	26	9 30	7.5 2.5 2	0	0	2.5 9	6 0.176	s-s to m-s-s, Tgp, Pgs to Mgs, and HGA	32	32	32	31	32
dc05e	Dosados Canyon	Tierra Loma Member	2	STS	Laminae	30	12 15.5	4 1 0.5	0	0.5	0 22.5	14 0.241	s-s to f-s-s, Mgp, Mgs, G-S-M, and HGA	252	252	336	336	294
EC01CC	Dosados Canyon	Tierra Loma Member	2	STS	Structureless	-			-	-			-	53	53	52	52	53
EC01DD	Dosados Canyon	Tierra Loma Member	2	STS	Structureless	-			-	-			-	58	61	53	56	57
MCTL02F	No Name Canyon	Tierra Loma Member	2	STS	Structureless	17.5	8.5 22.5	7 10.5	0	0	1.5 11.5	30 0.193	s-s to m-s-s, Md, Mgp to Lgp, and Mgs	2125	2112	1749	1763	1937

SWM03R	Capita Canyon	Dosados Member	2	STS	Structureless	24 12 18.5 6.5 1 0.5	0	0 0 5.5 32 0.161	s-s to m-s-s, Md, Mgp to Lgp, and Mgs	4734	4990	3261 328	7 4068
EC01S	Dosados Canyon	Tierra Loma Member	2	STS	Structureless	28.5 14.5 24 12.5 1 0	0	0 11 5 3.5 0.191	s-s to f-s-s, Tgp, Pgs to Mgs	32	26	37 3	7 33
dc04a (ii)	Dosados Canyon	Tierra Loma Member	2	STS	Laminae	35 11 22 2.5 0.5 1	7	0 0 16.5 4.5 0.265	s-s to m-s-s, Md, Mm, Tgp, Mgs, and HGA	281	281	258 25	8 270
dc02a (ii)	Dosados Canyon	Tierra Loma Member	2	STS	Laminae	39.5 15 15 8 1 1	0	0 19 5.5 4 0.267	s-s to c-s-s, Mm, Tgp to Mgp, and Pgs	153	133	754 79	1 458
EC01V(B)	Dosados Canyon	Tierra Loma Member	2	STS	Structureless	27 3.5 24.5 9 2.5 0	0	0 4.5 3.5 25.5 0.197	s-s to m-s-s, Mgp, Mgs, G-S-M, and SHA	506	508	413 43	7 466
EC01V(C)	Dosados Canyon	Tierra Loma Member	2	STS	Structureless	38 2.5 27 9.5 0 0	0	0 8.5 2 7 0.174	s-s to c-s-s, Tgp, Pgs, G-S-M, and SHA	-	-	-	
EC01GG	Dosados Canyon	Tierra Loma Member	2	STS	Structureless	23 11.5 27 13 0 2.5	0	0 4.5 11 4.5 0.158	s-s to f-s-s, Tgp, and Pgs	188	191	-	- 190
EC01HH	Dosados Canyon	Tierra Loma Member	2	STS	Structureless	28.5 4.5 28.5 4 2.5 0.5	0	0 0 0.5 31.5 0.166	s-s to f-s-s, Mgp, and Mgs	1634	1623	1688 167	6 1655
SWM03S	Capita Canyon	Dosados Member	2	STS	Margin Iaminae		-		-	17	17	-	- 17
dc04a (i)	Dosados Canyon	Tierra Loma Member	2	STS	Laminae	27 12.5 17.5 3 1 1	0	0 16 12.5 9.5 0.278	s-s to m-s-s, Md, Mm, Tgp, Mgs, and HGA	281		258 25	
								Mean (%) 12.3 Median (%) 7.8 STDEV* (%) 10.9 CV* 0.86			Med	n (md) lian (md) EV* (md)	586 190 1058 1.81
EC02G	Escapardo Canyon	Tierra Loma Member	2	SS	Structureless	19 12 21 6.5 1 0.5	0	0 2 11.5 26.5 0.211	f-s-s to m-s-s, Md, Mgp to Lgp, Ggs, and HGA	-		1498 153	
EC02I	Escapardo Canyon	Tierra Loma Member	2	SS	Structureless	20.5 8.5 23 10.5 0 2.5	0	0 2.5 21 11.5 0.129	f-s-s to m-s-s, Md, Mgp to Lgp, Ggs, and HGA	-	-	-	
EC02L	Escapardo Canyon	Tierra Loma Member	2	SS	Structureless	23 15 21 61.5 0	0	0 14 7.5 12 0.226	s-s to f-s-s, Md, Mm, Tgp to Mgp, and Mgs	158	164	154 16	1 2132
EC02P	Escapardo Canyon	Tierra Loma Member	2	SS	Structureless	26.5 10.5 19 9.5 0.5 3.5	0	0 4.5 13.5 12.5 0.166	s-s to f-s-s, Md, Mgp, and Mgs, G-S-M and HGA	257	275	-	-

EC02Q	Escapardo Canyon	Tierra Loma Member	2	SS	Structureless	21		72	24	5	2 0.5	0	0		2	13 2	5.5 0.151	s-s to m-s-s, Md, Mgp, and Mgs, and HGA	1669	1641	1021	996	1331
dc02a (ii)	Dosados Canyon	Tierra Loma Member	2	SS	Laminae	39.5	1	5 1	5	8	1 1	0	0		19 5	5.5	4 0.267	s-s to c-s-s, Mm, Tgp to Mgp, and Pgs	153	133	754	791	458
SCC01T	Rossetta Canyon	Tierra Loma Member	2	SS	Structureless	29	5.	5 26.	.5 7	7.5	0 0	0	0		1	32	4.5 0.200		401	402	422	427	413
ec01a (i)	Escapardo Canyon	Tierra Loma Member	2	SS	Laminae	30	6.	5 20.	.5	20	.5 0.5	0	0		0	9	31 0.249	s-s to m-s-s, Md, Lgp to Ggs, G-S-M, and HGA	3315	3315	2780	2780	3048
ec01a (ii)	Escapardo Canyon	Tierra Loma Member	2	SS	Laminae	25.5	!	51	8 5	5.5 5	.5 0.5	0	0		0	15	25 0.350	s-s to m-s-s, Md, Lgp, Ggs, G-S-M, and HGA	1409	1409	2313	2313	1861
ec01b (i)	Escapardo Canyon	Tierra Loma Member	2	SS	Laminae	24.5	7.	51	4 6	5.5	70	0	0		0	10 3	0.5 0.296	s-s to m-s-s, Md, Lgp, Ggs, G-S-M, and HGA	3236	3236	2335	2335	2786
ec01b (ii)	Escapardo Canyon	Tierra Loma Member	2	SS	Laminae	33	(91	6 5	5.5	01	1	0		0 15	5.5	19 0.331	s-s to m-s-s, Md, Lgp, Ggs, G-S-M, and HGA	283	283	237	237	260
EC02F	Escapardo Canyon	Tierra Loma Member	2	SS	Structureless	-		-	-	-		-	-		-	-		-	432	432	-	-	432
TG01H	Tumey Gulch	Upper Panoche Formation	1	SS	Structureless	-	-	-	-	-		-	_		-	-		-	13	15	155	162	86
TG01H (I)	Tumey Gulch	Upper Panoche Formation	1	SS	Structureless	-	-	-	-	-		-	_		-	-		-	16	15	17	18	17
EC02J	Escapardo Canyon	Tierra Loma Member	2	SS	Structureless	31	5.	5 20.	.5	7	3 0	0	0		0	10	28 0.205	f-s-s to c-s-s, Md, Lgp, and Pgs	2038	2064	2234	2195	2133
EC02K	Escapardo Canyon	Tierra Loma Member	2	SS	Mud clast breccias	27		4 32.	.5 9	9.5 0	.5 0	0	0	C).5	8	18 0.213	s-s to m-s-s, Md, Mgp, Mgs, and HGA	253	252	316	326	287
SB01G	Southwest Tumey	Tierra Loma Member	2	SS	Structureless	24	5.	52	2 7	7.5	2 0.5	0	0	1	.5 27	7.5	9.5 0.193	s-s to c-s-s, Md, Mgp, and Mgs	-	-	-	-	-
MC08H	No Name Canyon	Tierra Loma Member	2	SS	Structureless	26	1.	51	6 13	5.5 2	.5 1	0	0		2 7	7.5	30 0.182	s-s to f-s-s, Md, Lgp, Ggs, and HGA	1475	1475	2079	2092	1780
mc05a (i)	No Name Canyon	Tierra Loma Member	2	SS	Parallel Iaminae	30	10.	5 15.	.5	5	31	0	15.5		0 16	5.5	3 0.177	s-s to m-s-s, Md, Tgp, and Pgs	48	48	24	24	36

mc05a (ii)	No Name Canyon	Tierra Loma Member	2	SS	Parallel Iaminae	27	13	14.5	3	4	2.5	0	9.5	0	20.5	6 0).225	s-s to m-s-s, Md, Tgp, and Pgs	48	48	24	24	36
mc05g	No Name Canyon	Tierra Loma Member	2	SS	Structureless	31	5	17	10.5	5 2	0	0	0	0	10.5	30 0).298	s-s to m-s-s, Md, Lgp, and Mgs to Ggs	4556	4546	5236	5236	4894
dc06h	Dosados Canyon	Tierra Loma Member	2	SS	Laminae	32	8	15.5	6.5	5 1	0	0	0	0	9.5	27.5 0).231	s-s to m-s-s, Md, Mgp, Mgs to Ggs, G-S-M, and HGA	794	792	640	641	717
dc06f	Dosados Canyon	Tierra Loma Member	2	SS	Structureless	31.5	11	18	4	0	0	0	20 Mean Media STDE\ CV*	(%) an (%	b)	11 0 19.3 21.8 9.7 0.50).252	s-s to f-s-s, Mgp, and Mgs	-	Med	– ian (md ian (n EV* (n	nd)	- 1225 588 1300 1.06
EC01N(A)	Dosados Canyon	Tierra Loma Member	3	LAD	Structureless	32	5	33	18.5	5 3.5	0.5	0	0	1	1.5	5 0).173	s-s to m-s-s, Md and Mm, Tgp, Mgs, G-S-M, and HGA	102	102	163	158	131
EC01N(C)	Dosados Canyon	Tierra Loma Member	3	LAD	Structureless	30.5	6	37	11	3	0.5	0	0	1	6.5	4 0).184	s-s to m-s-s, Md and Mm, Tgp, Mgs, and HGA	104	105	118	121	112
EC01L(B)	Dosados Canyon	Tierra Loma Member	3	LAD	Structureless	28.5	2.5	29	7.5	6 0	0	0	0	0	10.5	18 0).194	s-s to m-s-s, Md, Mgp, Mgs, G-S-M, and HGA	327	326	284	271	302
EC01P(C)	Dosados Canyon	Tierra Loma Member	3	LAD	Structureless	27.5	6	24	15	5.5	1	0	0	0	5	16 0).193	s-s to c-s-s, Md, Mgp, Mgs, G-S-M, and HVA	164	160	177	177	129
EC01II(A)	Dosados Canyon	Tierra Loma Member	3	LAD	Structureless	33.4	7.5	26	9	0.5	1	0	0	2.5	7.5	12.5 0).171	f-s-s to m-s-s, Pgp, and Mgs	169	169	137	136	152
EC01II(C)	Dosados Canyon	Tierra Loma Member	3	LAD	Structureless	24.5	6.5	20	10.5	3	0.5	0	0	0	8	27 0).158	f-s-s to m-s-s, Mgp, and Lgs	4948	4947	-	-	4948
MCTL02J	No Name Canyon	Tierra Loma Member	2	LAD	Structureless	22	11	24	6.5	5 2.5	1.5	0	0	8	10	14.5 0).174	s-s to f-s-s, Mgp, and Pgs to Mgs	400	395	370	369	384
MCTL03C	No Name Canyon	Tierra Loma Member	2	LAD	Structureless	34.5	10.5	22.5	9.5	0	1	0	0	14	5	2.5 0).145	f-s-s to m-s-s, Mm, Tgp, and Pgs	-	-	-	-	-
MC08E	No Name Canyon	Tierra Loma Member	2	LAD	Stratified	24.5	17.5	20	6.5	0.5	0	0	0	27	2.5	0.5 0).143	s-s to m-s-s, Mm, Tgp, and Pgs	9	9	-	-	9

SB01L	Southwest Tumey	Tierra Loma Member	2	LAD	Structureless	2	23	3	34.	5 12	2.5 3	.5	1	0	0	3.5	12.	5	6.5 0.086	s-s, Md, Tgp, and Mgs	114	117	-	-	116
SB01B	Southwest Tumey	Tierra Loma Member	2	LAD	Structureless	25.	.5	13	2	7	6	10	.5	0	0	1		71	8.5 0.192	v-f-s-s to m-s-s, Md, Mgp, and Pgs	-	-	224	225	225
SCC01E	Rossetta Canyon	Dosados Member	2	LAD	Structureless	2	24	12	2	6	9	1	0	0	0	10.5	6.	5	11 0.195		164	155	143	134	149
SWM03D	Capita Canyon	Upper Panoche Formation	1	LAD	Structureless	27.	.5	6.5	17.	5 11	.5	10	.5 29	9.5	0	0)	2	3 0.124	s-s to f-s-s, Mgp, and Pgs	72	75	56	60	66
SWM03L	Capita Canyon	Dosados Member	1	LAD	Structureless	21.	.5	4	19.	5	5	0	0	0	8.5	9.5		9	22 0.162	s-s to m-s-s, Md, Mgp to Lgp, and Pgs	-	-	1179	1114	1147
WT01I	West Tumey	Dosados Member	1	LAD	Mud clast breccias	25.	.5	4	2	79).5	0	0	0	0	2.5	1	21	7.5 0.173	s-s to f-s-s, Md, Mgp, Mgs, and SHA	304	314	301	292	303
WT01K	West Tumey	Dosados Member	1	LAD	Margin Iaminae	3	34	8.5	21.	54	1.5 0	.5	1	0	0	22		5	3 0.162	s-s to m-s-s, Mm, Tgp, and Pgs	7	6	2	2	4
WT01M	West Tumey	Dosados Member	2	LAD	Margin Iaminae	23.	.5	9.5	27.	5	6	1	1	0	0	29	1	2	5 0.173	s-s to m-s-s, Mm, Md, Tgp, and Mgs	64	66	45	47	56
WT02C	West Tumey	Tierra Loma Member	2	LAD	Structureless	27.	.5	4.5	30.	5 16	5.5	1	0	0	0	0	2.	51	7.5 0.159	s-s to m-s-s, Mm, Md, Mgp, Mgs, G-S-M, and SHA	311	324	274	275	296
WT02F	West Tumey	Tierra Loma Member	2	LAD	Mud clast breccias	28.	.5	3	25.	5	10	0 0	.5 17	7.5	0	0	14.	5	0.5 0.156	s-s to c-s-s, Md, Mgp, and Pgs	2	2	5	5	4
wt06b	West Tumey	Marca Member	2	LAD	Pipes	35.	.5	7.5	2	28	8.5 0	.5	0	0	0	4	1	5	7 0.246	v-f-s-s to f-s-s, Md, Tgp, Ggs, and SHA	11	11	15	15	13
wt06c	West Tumey	Marca Member	2	LAD	Ріре	33.	.5	5.5	25.	5	5	0	0	0	3	0	10.	5	17 0.305	v-f-s-s to f-s-s, Md, Tgp, Ggs, and SHA	129	129	117	117	123
dc05b	Dosados Canyon	Tierra Loma Member	2	LAD	Pipes	2	29	9	18	8 5	5.5	31	.5	0	0.5	0	12.	5	18 0.137	f-s-s to m-s-s, Tgp, and Pgs	246	246	193	193	220
EC010(A)	Dosados Canyon	Tierra Loma Member	3	LAD	Margin Iaminae	36.	.5	3.5	26.	5	9	0	0	0	0	13		9	2.5 0.157	s-s to m-s-s, Tgp, Mgs, and HGA	12	13	70	69	41
EC010(C)	Dosados Canyon	Tierra Loma Member	3	LAD	Margin Iaminae	3	34	4	25.	5 14	1.5 1	.5 0	.5	7	0	0)	7	6 0.151	s-s to m-s-s, Md, Tgp, Pgs, and HGA	22	22	24	24	23
EC01O(B)	Dosados Canyon	Tierra Loma Member	3	LAD	Structureless		-	-		-	-	-	-	-	-	-		-		s-s to m-s-s, Md, Mgp, and Pgs	6198	6429	6253	6340	6305

EC01M(A)	Dosados Canyon	Tierra Loma Member	3	LAD	Structureless	– – – – – – – – – – – s-s to v-f-s-s, – – 366 368 Md, Tgp to Mgp, and Pgs	367
MCTL02R	No Name Canyon	Tierra Loma Member	2	LAD	Mud clast breccias	27 28	27
WT02B	West Tumey	Tierra Loma Member	2	LAD	Pipes	31 28 36 38	34
WT02H	West Tumey	Tierra Loma Member	2	LAD	Mud clast breccias	26 28 1 1	14
wt02b (i)	West Tumey	Tierra Loma Member	2	LAD	Laminae	4.5 9.5 18.5 7 0.5 0.5 0 0 0 17 12.5 0.131 s-s to f-s-s, Md, 391 298 188 283 Mgp, Pgs, and HGA	290
wt02a	West Tumey	Tierra Loma Member	2	LAD	Horizontal banding	23 15 14 8 7 1 0 0 0 25.5 6.5 0.181 s-s to v-f-s-s, 102 105 116 114 Tgp, Mgs, G-S-M, and HGA	109
wt02b (ii)	West Tumey	Tierra Loma Member	2	LAD	Laminae	31 13.5 16 8 4 1 0 0 0 15 11.5 0.142 s-s to f-s-s, Md, 391 298 188 283 Mgp, Pgs, and HGA	290
						Mean (%) 10,6 Mean (md) Median (%) 11 Median (md) STDEV* (%) 7,3 STDEV* (md) CV* 0,69 CV*	529 129 1388 2.62
MCTL02P	No Name Canyon	Tierra Loma Member	2	HAD	Structureless	29 8.5 18.5 11 0.5 1 0 0 14 17 0 0.171 s-s to m-s-s, Md and Mm, Tgp to Mgp, and Pgs	-
MCP01D	No Name Canyon	Upper Panoche Formation	1	HAD	Horizontal banding	7.5 3.5 24.5 8 3 0 20 0 0 2 1.5 0.235 s-s to m-s-s, Md – – – – and Mm, Tgp to Mgp, and Mgs	-
MC04Q	No Name Canyon	Marca Member	3	HAD	Horizontal banding	33 6 19.5 10 0 0.5 0 0 0 0 11 0.174 s-s to f-s-s, Md – – – – and Mm, Tgp, and Pgs	-
EC01A	Dosados Canyon	Dos Palos Member	3	HAD	Margin Iaminae	6.5 4 17 7 3 0 0 0 8 32.5 2 0.218 s-s to f-s-s, Md 39 39 9 9 and Mm, Tgp and Pgs	24
EC01E	Dosados Canyon	Dos Palos Member	3	HAD	Structureless	0.5 12.5 24.5 5.5 1 0 0 0 3.5 20 2.5 0.166 s-s to f-s-s, Md, 12 12 28 28 Tgp, and Pgs	20
EC01Q	Dosados Canyon	Tierra Loma Member	3	HAD	Structureless	28 5.5 26 15.5 2.5 0 0 0 16 3.5 3 0.231 s-s to m-s-s, 47 48 81 85 Tgp, and Pgs	65
EC01X	Dosados Canyon	Tierra Loma Member	2	HAD	Structureless	1.5 13.5 20 9.5 2.5 1 0 0 26 16 3 0.129 f-s-s, Mm, Tgp 239 234 297 302 to Mgp, Pgs, and SVA	268

MCP01A	Marca Canyon	Upper Panoche Formation	3	HAD	Horizontal banding	3 28.5 4.5 0 0 30.5 0 2.5 1.5 0 0.242 s-s to c-s-s, Md, Tgp to Mgp, and Mgs	-		-	-
MCTL03A	No Name Canyon	Dosados Member	3	HAD	Margin Iaminae	.5 26 14.5 0.5 0 0 0 13.5 9 4.5 0.162 s-s to m-s-s, Mm, Tgp to Tgp, and Pgs	-		31	31
MC04B	No Name Canyon	Tierra Loma Member	3	HAD	Horizontal banding	.5 28.5 13 6 1 0 0 4 5 5 0.163 v-f-s-s, Tgp to Mgp, Pgs, and SVA	26 2	5 45	43	34
MC04E	No Name Canyon	Marca Member	3	HAD	Horizontal banding	.5 23 15 2.5 1.5 0 0 9.5 11 7.5 0.198 f-s-s to c-s-s, Tgp, and Pgs	52 5	1 52	52	52
MC04G	No Name Canyon	Marca Member	3	HAD	Horizontal banding	5.5 20.5 15.5 3 1.5 0 0 12 9.5 5.5 0.199 s-s to m-s-s, Md and Mm, Tgp to Mgp, Pgs, and VGA	55 5	4 41	42	48
MC04J	No Name Canyon	Marca Member	3	HAD	Horizontal banding	8 26.5 6.5 4 0 0 0 0 13 2.5 0.189 s-s to m-s-s, Md and Mm, Tgp, Pgs, and VGA	23 2	38	8	16
MC04K	No Name Canyon	Marca Member	3	HAD	Horizontal banding	5 20.5 11 0 0.5 0 0 16 9 2.5 0.173 s-s to m-s-s, Md and Mm, Tgp, Pgs to Mgs, and SVGA	13 1	2 39	37	25
MC04M	No Name Canyon	Marca Member	3	HAD	Horizontal banding	5 19.5 9.5 1 0.5 0 0 7 6.5 13 0.154 s-s to m-s-s, Tgp, and Pgs to Mgs	146 14	7 113	114	130
MC04Q	No Name Canyon	Marca Member	3	HAD	Horizontal banding	6 19.5 10 0 0.5 0 0 0 11 19.5 0.174 s-s to m-s-s, Mgp, and Pgs to Mgs	-		-	-
MC04W	No Name Canyon	Marca Member	3	HAD	Horizontal banding	1 23 7 1 0.5 0 0 25 15 4 0.141 s-s to m-s-s, Tgp to Mgp, Pgs, and VGA	47 4	5 –	-	46
SCC01D	Rossetta Canyon	Dosados Member	2	HAD	Mud clast breccias	16 22 8.5 0 0.5 0 0 2 7.5 8.5 0.183 s-s to m-s-s, Md, Tgp, Pgs, and VGA	-		-	-
SCC01G	Rossetta Canyon	Dosados Member	2	HAD	Mud clast breccias	.5 27 14 3.5 0 0 0 5 4 1.5 0.173 s-s to m-s-s, Md, Tgp, and Pgs	13 1	28	7	10
SCC01R	Rossetta Canyon	Tierra Loma Member	2	HAD	Deformed laminae	5 19 9.5 9.5 1 0 0 2 14.5 5.5 0.154 s-s to c-s-s, Tgp, Pgs, and VGA	56 5	4 86	80	69
SCC01W	Rossetta Canyon	Tierra Loma Member	3	HAD	Structureless	.5 26 9.5 3.5 0 0 0 11 2.5 9.5 0.180 s-s to c-s-s, Md, Tgp, and Pgs	70 7	1 –	-	70
SCC01Z	Rossetta Canyon	Tierra Loma Member	3	HAD	Mud clast breccias	7 27.5 6.5 2.5 0 0 0 2.5 15.5 3.5 0.194 s-s to f-s-s, Md, Tgp, and Mgs	79 7	7 –	-	78
SCC02U	Rossetta Canyon	Dos Palos Member	3	HAD	Structureless	5 13.5 5.5 4 0.5 0 4 8.5 26 13 0.233 s-s to c-s-s, Md, Mgp, and Mgs	153 15	1 –	-	152

SWM03O	Capita Canyon	Dosados Member	2	HAD	Structureless	0 15 23.5 11.5 1.5 0 0 0 0 5 13.5 0.187 s-s to c-s-s, Md, 350 345 Mgp, Pgs, and VGA	239 250) 296
SWM02F	Capita Canyon	Upper Panoche Formation	1	HAD	Pipes	8.5 21.5 9.5 6.5 1.5 8 12 0 7 0.5 0.138 s-s to m-s-s, 6 6 Md, Mgp, Mgs, and VGA	11 10) 8
SWM02Q	Capita Canyon	Upper Panoche Formation	1	HAD	Pipes	13.5 21.5 10 2 0 16 0 0 6 3.5 0.174 s-s to m-s-s, Md, 138 141 Tgp, and Pgs	107 105	5 122
SWM02R	Capita Canyon	Upper Panoche Formation	1	HAD	Pipes	5 11 23 7.5 3 0.5 9 0 2 12 0.5 0.153 s-s, Mm, Tgp, 1 4 Pgs, and VGA	8 8	3 5
SWM02U	Capita Canyon	Upper Panoche Formation	1	HAD	Pipes	6 27 5 0 0 6.5 0 0 27 0.5 0.149 s-s to f-s-s, Md, 3 4 Mgp, Pgs, and VGA	7 8	36
SWM02V	Capita Canyon	Upper Panoche Formation	1	HAD	Pipes	0 12.5 21 7.5 0 0 18 0 0 9 1 0.220 s-s to m-s-s, Md, 7 8 Mgp, and Pgs	1 1	4
SWM02W	Capita Canyon	Upper Panoche Formation	1	HAD	Deformed laminae	8 26 7.5 1.5 0 13.5 0 0 12 4 0.152 s-s to m-s-s, Md, 23 25 Mgp, and Pgs	7 7	7 16
mce03c	Marca Canyon	Dos Palos Member	3	HAD	Margin Iaminae	10 33 11 0 0 0 0 58 30 2 0.329 f-s-s to m-s-s, 22 26 Md and Mm, Mgp, and Pgs	13 13	5 19
SWM03AA	Capita Canyon	Tierra Loma Member	3	HAD	Mud clast breccias	18 23 7 2 0.5 5.5 0 0 14.5 3 0.156 s-s to m-s-s, Md, 1 2 Mgp, and Pgs	1 1	1
SWM03DD	Capita Canyon	Marca Member	3	HAD	Margin Iaminae	3.5 34 5.5 2 1 0 0 6 5 10 0.155 s-s to m-s-s, Md, 76 76 Tgp, and Pgs		- 76
WT02X	West Tumey	Marca Member	3	HAD	Mud clast breccias	4 18 4.5 0 0 0 0 9.5 17 3 0.141 s-s to m-s-s, Md 30 33 and Mm, Tgp, and Pg	1 1	16
dc03a	Dosados Canyon	Tierra Loma Member	3	HAD	Horizontal banding	5 10 15 4.5 2.5 0 0.5 4.5 19.5 12.5 6 0.246 s-s to m-s-s, Md 91 91 and Mm, Tgp, and Mgs	88 88	3 90
dc03b (i)	Dosados Canyon	Tierra Loma Member	3	HAD	Margin Iaminae	7 22 6.5 1.5 0 0 0 13.5 7.5 8 0.319 s-s to m-s-s, 112 112 Mm, Tgp, and Pgs	71 71	91
dc03b (ii)	Dosados Canyon	Tierra Loma Member	3	HAD	Vertical laminae	14.5 22 15.5 0.5 0 0 0 0 6.5 4.5 0.328 s-s to c-s-s, Md 112 112 and Mm, Tgp, and Pgs	71 71	91
mc04a	Marca Canyon	Upper Panoche Formation	1	HAD	Vertical Iaminae	11 16.5 9 0.5 0.5 24 0 0 10 0.5 0.348 s-s to c-s-s, Md 1 1 and Mm, Mgp, and Pgs to Mgs	6 6	5 3
mc04d	Marca Canyon	Upper Panoche Formation	1	HAD	Vertical laminae	6 24 6 5.5 0 26 0.5 0 0.5 0.5 0.296 f-s-s to m-s-s, 3 3 Md and Mm, Tgp, and Pgs	2 3	3 2.75
mc07a	Marca Canyon	Upper Panoche Formation	2	HAD	Margin Iaminae	11.5 22.5 5.5 0.5 3 0 7 0 5.5 6.5 0.245 s-s to f-s-s, Tgp, 10 11 Pgs to Mgs, and SVGA		- 10.5

mce03d	Marca Canyon	Dos Palos Member	3	HAD	Mud clast breccias	24.5	6 14	4.5	2 1.	50	0	0	04	8.5	4 0.	192	s-s to m-s-s, Md, Tgp, and Pgs	9	12	9	7	9
TH03B	Southwest Tumey	Dos Palos Member	3	HAD	Margin laminae	-	-	-	-		-	-	-	-	-	-	igp, and rgs	77	80	-	-	78
ABS01B	Tumey Gulch	Tierra Loma Member	2	HAD	Structureless	-	-	-	-		-	-	-	-	-	-	-	4	4	-	-	4
T401I	Tumey Gulch	Tierra Loma Member	2	HAD	Structureless	-	-	-	-		-	-	-	-	-	-	-	3	4	4	4	4
SB01H	Southwest Tumey	Tierra Loma Member	3	HAD	Banded	-	-	-	-		-	-	-	-	-	-	-	69	69	133	133	101
GCP01K	Tumey Gulch	Tierra Loma Member	2	HAD	Margin Iaminae	-	-	-	-		-	-	-	-	-	-	-	1	1	1	1	1
GCP01N	Tumey Gulch	Tierra Loma Member	2	HAD	Host mudstone rich breccias		-	-	-		-	-	-	-	-	-	s-s to m-s-s, Md, Tgp, and Pgs	35	32	-	-	34
GCP01P	Tumey Gulch	Tierra Loma Member	2	HAD	Margin Iaminae	-	-	-	-		-	-	-	-	-	-	s-s to m-s-s, Md, Mgp, and Pgs	3	3	13	13	8
SWC02K	Capita Canyon	Marca Member	3	HAD	Margin Iaminae	-	-	-	-		-	-	-	-	-	-	-	42	43	26	26	34
SWC02J	Capita Canyon	Marca Member	3	HAD	Pipes	-	-	-	-		-	-	-	-	-	-	-	2	3	-	-	3
SWC04C	Capita Canyon	Marca Member	3	HAD	Margin Iaminae	-	-	-	-		-	-	-	-	-	-	-	14	14	-	-	14
SCC010	Rossetta Canyon	Tierra Loma Member	2	HAD	Pipes	-	-	-	-		-	-	-	-	-	-	-	9	8	57	57	33
SCC01JJ	Rossetta Canyon	Tierra Loma Member	3	HAD	Margin Iaminae	-	-	-	-		-	-	-	-	-	-	-	9	9	14	13	11
EC02Z	Escapardo Canyon	Marca Member	3	HAD	Structureless	-	-	-	-		-	-	-	-	-	-	-	46	45	109	109	77
EC02TTT	Escapardo Canyon	Marca Member	3	HAD	Mud clast breccias	-	-	-	-		-	-	-	-	-	-	-	1	2	11	11	6
ECO2UUU	Escapardo Canyon	Marca Member	3	HAD	Mud clast breccias	-	-	-	-		-	-	-	-	-	-	-	6	6	2	3	4
EC02WWW	Escapardo Canyon	Marca Member	3	HAD	Structureless	-	-	-	-		-	-	-	-	-	-	-	18	17	2	2	10
TK/MK04A	No Name Canyon	Dos Palos Member	3	HAD	Banded	-	-	-	-		-	-	-	-	-	-	-	39	42	21	21	31
MC040	No Name Canyon	Marca Member	3	HAD	Banded	-	-	-	-		-	-	-	-	-	-	s-s to c-s-s, Md, Tgp, and Pgs	54	52	57	57	55
MC04V	No Name Canyon	Dos Palos Member	3	HAD	Banded	-	-	-	-		-	-	-	-	-	-	f-s-s to c-s-s, Md, Tgp, and Pgs	126	115	50	48	85
MCP01E	Marca Canyon	Upper Panoche Formation	1	HAD	Margin Iaminae	-	-	-	-		-	-	-	-	-	-	s-s to m-s-s, Md, Mgp, and Pgs	13	14	18	15	15
MCTL03K	No Name Canyon	Tierra Loma Member	3	HAD	Margin Iaminae	-	-	-	-		-	-	-	-	-	-	-	20	20	19	19	20

MC04AA	No Name Canyon	Dos Palos Member	3	HAD	Banded	-	-	-	-	-	-	-	-	-	-	-	-	-	s-s to m-s-s, Md, Tgp, and Pgs	-	-	56	57	5	56
MC05B	No Name Canyon	Dos Palos Member	3	HAD	Mud clast breccias	-	-	-	-	-	-	-	-	-	-	-	-	-	f-s-s, Md and Mm, Tgp, and Pgs	1	1	1	1		1
MC05F	No Name Canyon	Dos Palos Member	3	HAD	Mud clast breccias	-	-	-	-	-	-	-	-	-	-	-	-	-	_	57	54	18	17	3	37
EC01B	Dosados Canyon	Dos Palos Member	3	HAD	Margin Iaminae	-	-	-	-	-	-	-	-	-	-	-	-	-	s-s to f-s-s, Md and Mm, Tgp, and Pgs	91	89	60	60	7	75
EC01D	Dosados Canyon	Dos Palos Member	3	HAD	Structureless	-	-	-	-	-	-	-	-	-	-	-	-	-	s-s to f-s-s, Md, Tgp to Mgp, and Mgs	207	210	385	391	29	8
EC01VA	Dosados Canyon	Tierra Loma Member	2	HAD	Structureless	-	-	-	-	-	-	-	-	-	-	-	-	-	-	1802	1898	3370	3181	256	53
EC01I	Dosados Canyon	Dos Palos Member	3	HAD	Structureless	-	-	-	-	-	-	-	-	-	-	-	-	-	-	41	40	-	-	4	40
EC01J	Dosados Canyon	Dos Palos Member	3	HAD	Structureless	-	-	-	-	-	-	-	-	-	-	-	-	-	-	26	25	36	32	3	30
WT02Z	West Tumey	Marca Member	3	HAD	Mud clast breccias	-	-	-	-	-	-	-	-	-	-	-	-	-	-	24	25	-	-	2	25
WT02HH	West Tumey	Marca Member	3	HAD	Margin Iaminae	-	-	-	-	-	-	-	-	-	-	-	-	-	-	5	5	15	16	1	10
SWM02C	Capita Canyon	Upper Panoche Formation	1	HAD	Pipes	-	-	-	-	-	-	-	-	-	-	-	-	-	-	8	8	1	1		5
SWM02J	Capita Canyon	Upper Panoche Formation	1	HAD	Pipes	-	-	-	-	-	-	-	-	-	-	-	-	-	s-s to m-s-s, Md, Mgp, and Pgs	1	1	-	-		1
SWM02P	Capita Canyon	Upper Panoche Formation	1	HAD	Pipes	-	-	-	-	-	-	-	-	-	-	-	-	-	_	61	9	6	23	2	25
SWM03B	Capita Canyon	Upper Panoche Formation	1	HAD	Banded	-	-	-	-	-	-	-	-	-	-	-	-	-	s-s to c-s-s, Md, Tgp, and Pgs	38	41	61	69	5	52
SWM03C	Capita Canyon	Upper Panoche Formation	1	HAD	Pipes	-	-	-	-	-	-	-	-	-	-	-	-	-	-	8	8	3	3		6
SWM03N	Capita Canyon	Dosados Member	2	HAD	Mud clast breccias	-	-	-	-	-	-	-	-	-	-	-	-	-	-	7	7	11	11		9
SWM03T	Capita Canyon	Tierra Loma Member	2	HAD	Margin Iaminae	-	-	-	-	-	-	-	-	-	-	-	-	-	-	14	15	-	-	1	14
SWM03W	Capita Canyon	Tierra Loma Member	2	HAD	Mud clast breccias	-	-	-	-	-	-	-	-	-	-	-	-	-	-	2	2	2	2		2
SWM03X	Capita Canyon	Tierra Loma Member	2	HAD	Mud clast breccias	-	-	-	-	-	-	-	-	-	-	-	-	-	-	25	25	17	18	2	21
SWM03EE	Capita Canyon	Marca Member	3	HAD	Mud clast breccias	-	-	-	-	-	-	-	-	-	-	-	-	-	-	-	-	73	72	7	72
SWM03FF	Capita Canyon	Marca Member	3	HAD	Mud clast breccias	-	-	-	-	-	-	-	-	-	-	-	-	-	-	32	32	53	54	4	43

SWM04F	Capita Canyon	Marca Member	3	HAD	Mud clast breccias	-		-	-	-	-	-	-	-	-	-	-		14	12	7	7	10
EC01F	Dosados Canyon	Dos Palos Member	3	HAD	Structureless	19) 3	3 2	21 10	0.5	1	0	0	0	16.8	32	5.5 0.22	0 s-s to m-s-s, Md and Mm, Tgp to Mgp, Mgs, and HGA	48	49	23	33	38
EC01H	Dosados Canyon	Dos Palos Member	3	HAD	Mud clast breccias	17	4.5	5 18	.5 (6.5	01.	5	0	0	11	25	16 0.16	0 s-s to f-s-s, Md and Mm, Mgp, Ggs, G-S-M, and HGA	239	234	297	302	268
EC01Y	Dosados Canyon	Tierra Loma Member	2	HAD	Structureless	36.5	6 4.5	5 32	.5 1	1.5	0 0.	5	0	0	6.5	1.5	4.5 0.12	4 f-s-s, Tgp, Mm, Tgp, Ggs, G-S-M, and HGA	69	65	23	23	45
EC01AA	Dosados Canyon	Tierra Loma Member	2	HAD	Structureless	24	12.	5 2	27	83	5.5 1.	5	0	0	4.5	5	14 0.19	0 s-s to c-s-s, Tgp, and Pgs	184	183	281	279	231
EC01G	Dosados Canyon	Dos Palos Member	3	HAD	Structureless	-		-	-	-	-	-	-	-	-	-	-		157	155	202	203	179
WT02B	West Tumey	Tierra Loma Member	2	HAD	Pipes	-		-	-	-	-	-	-	-	-	-	-		31	28	36	38	34
														Mean (5.3					an (mo	,	81
														Median		4					dian (r		30.5
														STDEV* CV*	(%)	4.1 0.8				SID CV ^a) *V3(nd)	282 3.48
ec01a	Escapardo	Upper Panoche	1	РВ	Parallel	35.5	5 15	5 16	.5	5.5 1	.5 1.	5 20		0	0	3		6 s-s to m-s-s, Md,	7	9	29	29	19
	Canyon	Formation			laminae													Mgp, and Mgs					
ec02a	Escapardo Canyon	Upper Panoche Formation	1	PB	Structureless	32.5	5 17	7 21	.5 3	3.5 1	.5 0.	5 21	.5	0	0	2.5	0 0.22	5 s-s to m-s-s, Md, Mgp to Lgp,	1	1	4	4	3
SWM02K																		Mgs, and HGA					
	Capita Canvon	Upper Panoche	1	РВ	Stratified	34.5	9.5	5 19	.5 (6.5 1	.5 1.	5 22	.5	0	0	1	3.5 0.00	Mgs, and HGA 1 s-s to m-s-s, Lgp,	60	61	6	6	33
SWM02A	Canyon Capita		1 1	PB PB	Stratified Structureless	34.5 28.5			.5 (25		.5 1. .5 0.			0 0	0 0	1 1		Mgs, and HGA	60 30	61 30	6 70	6 71	33 50
	Canyon Capita Canyon Capita	Upper Panoche Formation Upper Panoche				28.5		1 2	25	9 1		5	18		0	1	2 0.10	Mgs, and HGA 1 s-s to m-s-s, Lgp, and Mgs 6 s-s to m-s-s, Lgp, and Mgs 8 s-s to f-s-s, Lgp,					
SWM02A	Canyon Capita Canyon	Upper Panoche Formation Upper Panoche Formation Upper Panoche	1	PB	Structureless	28.5	5 14 5 9.5	1 2 5 2	25	9 1 7 3	.5 0. 5.5	5	18	0	0	1	2 0.10 0.5 0.0	Mgs, and HGA 1 s-s to m-s-s, Lgp, and Mgs 6 s-s to m-s-s, Lgp, and Mgs 8 s-s to f-s-s, Lgp, Mgs, and HGA 0 s-s to m-s-s, Mgp to Lgp, and Pgs Woody	30	30			50
SWM02A SWM02B	Canyon Capita Canyon Capita Canyon Capita	Upper Panoche Formation Upper Panoche Formation Upper Panoche Formation Upper Panoche	1 1	PB PB	Structureless Stratified	28.5 23 23	5 14 5 9.5	1 2 5 2	25 20 18 !	9 1 7 3 5.5	.5 0. 5.5 0	5 0 0	18 34 0	0	0	1 2.5	2 0.10 0.5 0.0	Mgs, and HGA 1 s-s to m-s-s, Lgp, and Mgs 6 s-s to m-s-s, Lgp, and Mgs 8 s-s to f-s-s, Lgp, Mgs, and HGA 0 s-s to m-s-s, Mgp to Lgp, and Pgs Woody fragments	30 51	30 52	70	71	50 52

SWM03E	Capita Canyon	Upper Panoche Formation	1	РВ	Stratified	33.5	16	19	6	2	20	0	0	23	0	0.5	0.165	s-s to m-s-s, Mm, Mgp to Lgp, and Pgs	-	-	-	1	1
SWM03F	Capita Canyon	Upper Panoche Formation	1	РВ	Stratified	23.5	8.5	28	8	. () 2	27.5	0	0	2.5	0.5	0.177	f-s-s to m-s-s, Mm, Mgp to Lgp, Mgs, and HGA	4	4	_	-	4
mc06a(i)	No Name Canyon	Dos Palos Member	2	Thin-bedded slope siltstones	Laminae	33	8.5	25	3	1	1 2.5	0	0	7.5	15.5	4	0.160	f-s-s to m-s-s, Mm, Tgp, Mgs, and HGA	7	8	1	1	4
mc06b	No Name Canyon	Dos Palos Member	2	Thin-bedded slope siltstones	Laminae	30	7.5	15	3.5	0.5	53	0	0	27	9	4.5	0.262	f-s-s to m-s-s, Mm, Tgp, and Pgs	12	13	12	15	13
MC08A	Marca Canyon	Upper Panoche Formation	1	РВ	Stratified	43	4	45	8	6	5 1	30	0	0	3	4	0.166	f-s-s to m-s-s, Mm, Lgp, and Pgs	173	167	46	66	113
MC08B	Marca Canyon	Upper Panoche Formation	1	РВ	Stratified	29	8	22.5	11.5	1	0.5	23.5	0	0	0	1.5	0.184	f-s-s to m-s-s, Mm, Mgp, and Pgs	60	60	161	161	111
mc01a	Marca Canyon	Upper Panoche Formation	1	РВ	Parallel Iaminae	34	13.5	25.5	5	1.5	5 1.5	14.5	0	0	4	1	0.269	f-s-s to m-s-s, Mm, Mgp to Lgp, Mgs to Ggs, and HGA	18	18	15	15	17
mc01b	Marca Canyon	Upper Panoche Formation	1	РВ	Deformed laminae	35.5	19	23	7	' 1	0.5	13.5	0	0	0.5	0.5	0.302	f-s-s to m-s-s, Mm, Mgp to Lgp, and Mgs	1	1	5	5	3
WT01A	West Tumey	Upper Panoche Formation	1	PB	Stratified	21	11.5	17	6.5	(0 0.5	35.5	0	0	1	0.5	0.170	s-s to c-s-s, Lgp, and Pgs	3	3	3	3	3
WT01B	West Tumey	Upper Panoche Formation	1	РВ	Parallel Iaminae	18.5	4.5	10	3	(0 0	0	0.5	62.5	0.5	0.5	0.095	s-s, Mm, Tgp, and Pgs	3	3	3	3	3
WT01G	West Tumey	Upper Panoche Formation	1	РВ	Structureless	34.5	8	25.5	12.5	(0 0	0	0	1	8.0	10.5	0.213	s-s, Tgp, and Pgs	-	-	157	154	156
VABMPF01A	Panoche Road	Middle Panoche Formation	1	PB	Structureless	23.5	26	20.5	10	7	70	0	0	0	2.5	10.5	0.159	s-s to m-s-s, Tgp, and Pgs	194	187	132	131	161
VABMPF01B	Panoche Road	Middle Panoche Formation	1	РВ	Stratified	10.5	3	1	3.5	(0 0	0	0	0	0	0.5	0.258	s-s, Tgp, and Pgs	5	5	-	-	5
VABMPF01C	Panoche Road	Middle Panoche Formation	1	РВ	Structureless	22	19	26.5	13	() 2.5	0	0	0	3	6.5	0.173	s-s to m-s-s, Md, Tgp, and Pgs	143	144	129	144	140
VABMPF01D	Panoche Road	Middle Panoche Formation	1	РВ	Structureless	31	20	25	6.5	1.5	5 1	0	0	5.5	5.5	4	0.190	s-s to m-s-s, Tgp, and Pgs	63	63	28	29	46
VABMPF01E		Middle Panoche Formation	1	PB	Structureless	23.5	13.5	32.5	10.5	5.5	5 1	0	2.5	0	2	9	0.170	s-s to m-s-s, Tgp, and Mgs	139	144	73	70	107
VABMPF01G		Middle Panoche Formation	1	РВ	Structureless	29.5	14	26	11	5	5 0.5	0	0	9	2	3	0.121	s-s to m-s-s, Mm, Tgp, and Mgs	4	4	3	4	4

pf02a	Panoche Road	Middle Panoche Formation	1	РВ	Laminae	33.5	17	25.5	4.5	3	0	14.5		0	0	2	5	0.27	7 s-s to m-s-s, Mm Mgp to Lgp, Mgs to Ggs, and HGA	ı, 25	25	21	23	2	24
mc06a(ii)	No Name Canyon	Dos Palos Member	2	Thin-bedded slope siltstones	Laminae	28	8	21.5	3.5	1	2	0.5	17	.5	01	7.5	0.5	0.11		7	8	1	1		4
SCC01A	Rossetta Canyon	Dosados Member	1	РВ	Pillars	31.5	10	24	5	3	1	0		0	1.5	8.5	15.5	0.17	7 s-s to m-s-s, Md Mgp, Mgs, and HGA	, –	-	-	-		-
ABS01A	Tumey Gulch	Upper Panoche Formation	1	РВ	Structureless	-	-	-	-	_	-	-		-	-	-	-			10	10	14	14	1	12
ABS01C	Tumey Gulch	Upper Panoche Formation	1	РВ	Margin Iaminae	-	-	-	-	-	-	-		-	-	-	-			23	23	19	21	2	22
ABS02A	Tumey Gulch	Upper Panoche Formation	1	РВ	Structureless	-	-	-	-	_	-	-		-	-	-	-			1	1	9	9		5
ABS02C	Tumey Gulch	Upper Panoche Formation		РВ	Host mudstone rich breccias	-	-	-	-	_	-	-		-	-	-	-			7	8	5	5		6
ABS03A	Tumey Gulch	Upper Panoche Formation		РВ	Structureless	-	-	-	-	-	-	-		-	-	-	-			8	7	12	13	1	10
SWM03J	Capita Canyon	Upper Panoche Formation		РВ	Stratified	-	-	-	-	-	-	-		-	-	-	-	•		1	1	1	1		1
PPR01F	Panoche Road	Upper Panoche Formation	1	РВ	Structureless	30.5	12.5	23	3	4.5	0.5	23.5		0		2.5		0.31	6 s-s to c-s-s, Mm Mgp, and Mg		-	-	-		-
													Med	an (%) dian ()EV* (%)	3,4 2 3,5 1.1	8				Мес	n (md lian (n EV* (n	nd)	39 1 48 1.2	17 3.6
mce01b	Marca Canyon	Dos Palos Member	Extrudite	4	Horizontal laminae	29	6.5	24	2	0.5	0	22.5		0	6 1	2.5	3	0.31	7 s-s to f-s-s, Md, Mgp, and Pgs		-	-	-		-
WT02KK	West Tumey	Dos Palos Member	Extrudite	4	Mud clast breccias	29	1.5	22	4.5	5.5	1	24.5		0	0	12	0	0.0	9 s-s to v-f-s-s, Md, Mgp, Pgs and HGA	_	-	-	-		-
SWM05E	Capita Canyon	Dos Palos Member	Extrudite	4	Structureless	29.5	4.5	23	3	2.5	1.5	25		0	01	0.5	0	0.16	9 f-s-s to m-s-s, Md, Mgp to Lgp, Mgs, and HGA	-	-	_	-		-
SCC02V	Rossetta Canyon	Dos Palos Member	Extrudite	4	Structureless	37	9	22	8.5	5	1	0		0	0.5	8.5	8.5	0.16	8 s-s to f-s-s, Md, Mgp, and Mgs	-	-	-	-		-
SCC02X	Rossetta Canyon	Dos Palos Member	Extrudite	4	Mud clast breccias	28.5	1.5	23.5	7	0	0	31		0	0	8	0.5	0.16	-		3	2	3		3
mce03a	Marca Canyon	Dos Palos Member	Extrudite	4	Horizontal banding	35.5	15.5	22.5	4.5	0.5	0	17		0	0	1.5	3	0.29	7 v-f-s-s to m-s-s, Md, Mgp, and Mgs		13	24	25	2	21

MC05D	No Name Canyon	Dos Palos Member	Extrudite	4	Horizontal laminae	38	4 22.5	6	0	0 18.5	5 0)	3	8	0 0.188	f-s-s to m-s-s, Md, Mgp, and Mgs	2	2	4	4	3
SWM05F	Capita Canyon	Dos Palos Member	Extrudite	4	-	-		-	-			-	-	-		s-s to m-s-s, Md, Tgp, and Pgs	1	2	-	-	2
EC02AAAA	Escapardo Canyon	Marca Member	-	4	-	-		-	-			-	-	-		-	5	6	2	2	4
	,										Mean	(%)		2.1				Mean	(md)		6.6
											Medi	• •		0.5					an (mo	l)	3
											STDE			3.1					V* (ma	·	8
											CV*		-	1.48	3			CV*		-	1.21

*Tierra Loma Member = Tierra Loma Shale Member; Marca Member = Marca Shale Member; Dos Palos Member = Dos Palos Shale Member; MLS = multilayer sill; STS = staggered sill; SS = stepped sill; LAD = low-angle dike; HAD = high-angle dike.

**Q = quartz; L = lithics; F = feldspar; PI = plagioclase feldspar; Mi = mica; G = glaucony; CC = carbonate cement; QC = quartz cement; Mm = mud matrix; Md = mudstone clasts; Ø = porosity; s-s = silt-size grains; m-s-s = medium sand-size grains; v-f-s-s = very fine sand-size grains; f-s-s = fine sand-size grains; c-s-s = coarse sand-size grains; Tgp = tight grain packing; Mgp = moderate grain packing; Pgs = poor grain sorting; Mgs = moderate grain sorting; GS-M = grain-size microgradation; HGA = horizontal grain alignment; Lgp = lose grain packing; Ggs = good grain sorting; SHA = subhorizontal grain alignment; VGA = vertical grain alignment; SVGA = subvertical grain alignment.

 $^{\dagger}k_{h1}$ = first horizontal-permeability measurement; k_{h2} = second horizontal-permeability measurement; k_{v1} = first vertical-permeability measurement; k_{v2} = second vertical-permeability measurement; k_{a} = average permeability.

Appendix 15. Sample, Location, Element, and Pore Size from Sandstone Sills and Dikes in the Panoche Giant Injection Complex

Camplo	Location	Element*	Pore Size (mm)	Sample
Sample			. ,	MC04W
	0.8 m) and Thick (~5			MC04W
MC07E	Marca Canyon	MLS	0.05	MC04W
MC07E	Marca Canyon	MLS	0.03	EC01HH
MC07E	Marca Canyon	MLS	0.02	EC01HH
MC07E	Marca Canyon	MLS	0.03	EC01HH
MC07E	Marca Canyon	MLS	0.05	
MC07E	Marca Canyon	MLS	0.16	Low-angl
MC07E	Marca Canyon	MLS	0.05	EC01HH
MC07E	Marca Canyon	MLS	0.02	EC01HH
MC07E	Marca Canyon	MLS	0.02	EC01HH
MC07E	Marca Canyon	MLS	0.02	EC01HH
MC07E	Marca Canyon	MLS	0.03	EC01HH
mc05g	No Name Canyon	SS	0.03	EC01HH
mc05g	No Name Canyon	SS	0.12	EC01HH
mc05g	No Name Canyon	SS	0.05	EC01HH
mc05g	No Name Canyon	SS	0.05	EC01HH
mc05g	No Name Canyon	SS	0.04	EC01HH
mc05g	No Name Canyon	SS	0.07	EC01HH
mc05g	No Name Canyon	SS	0.32	EC01HH
mc05g	No Name Canyon	SS	0.03	EC01HH
mc05g	No Name Canyon	SS	0.03	EC01HH
mc05g	No Name Canyon	SS	0.02	EC01HH
nc05g	No Name Canyon	SS	0.06	EC01HH
nc05g	No Name Canyon	SS	0.1	EC01HH
nc05g	No Name Canyon	SS	0.14	EC01HH
nc05g	No Name Canyon	SS	0.03	EC01HH
nc05g	No Name Canyon	SS	0.02	EC01HH
nc05g	No Name Canyon	SS	0.02	EC01HH
nc05g	No Name Canyon	SS	0.07	EC01HH
nc05g	No Name Canyon	SS	0.02	EC01HH
nc05g	No Name Canyon	SS	0.02	
nc05g	No Name Canyon	SS	0.05	EC01HH
nc05g	No Name Canyon	SS	0.04	EC01HH
		SS		EC01HH
nc05g	No Name Canyon	SS	0.03	EC01HH
nc05g	No Name Canyon		0.03	EC01HH
nc05g	No Name Canyon	SS	0.04	EC01HH
nc05g	No Name Canyon	SS	0.01	EC01HH
mc05g	No Name Canyon	SS	0.02	EC01HH
nc05g	No Name Canyon	SS	0.1	EC01HH
nc05g	No Name Canyon	SS	0.03	EC01HH
nc05g	No Name Canyon	SS	0.02	EC01HH
nc05g	No Name Canyon	SS	0.04	EC01HH
nc05g	No Name Canyon	SS	0.14	EC01HH
nc05g	No Name Canyon	SS	0.08	EC01HH
nc05g	No Name Canyon	SS	0.04	EC01HH
nc05g	No Name Canyon	SS	0.15	EC01HH
nc05g	No Name Canyon	SS	0.07	EC01HH
nc05g	No Name Canyon	SS	0.03	EC01HH
				EC01HH
	e Sandstone Dike			EC01HH
MC04W	No Name Canyon	HAD	0.02	EC01HH
MC04W	No Name Canyon	HAD	0.02	EC01HH
MC04W	No Name Canyon	HAD	0.02	EC01HH
MC04W	No Name Canyon	HAD	0.03	EC01HH
MC04W	No Name Canyon	HAD	0.02	EC01HH

Appendix 15. Continued

Sample	Location	Element*	Pore Size (mm)
MC04W	No Name Canyon	HAD	0.07
MC04W	No Name Canyon	HAD	0.05
MC04W	No Name Canyon	HAD	0.06
EC01HH	Dosados Canyon	LAD	0.21
EC01HH	Dosados Canyon	LAD	0.4
EC01HH	Dosados Canyon	LAD	0.05
Low-angle	e Sandstone Dike		
EC01HH	Dosados Canyon	LAD	0.04
EC01HH	Dosados Canyon	LAD	0.05
EC01HH	Dosados Canyon	LAD	0.02
EC01HH	Dosados Canyon	LAD	0.05
EC01HH	Dosados Canyon	LAD	0.12
EC01HH	Dosados Canyon	LAD	0.07
EC01HH	Dosados Canyon	LAD	0.07
EC01HH	Dosados Canyon	LAD	0.04
EC01HH	Dosados Canyon	LAD	0.03
EC01HH	Dosados Canyon	LAD	0.03
EC01HH	Dosados Canyon	LAD	0.03
EC01HH	Dosados Canyon	LAD	0.02
EC01HH	Dosados Canyon	LAD	0.05
EC01HH	Dosados Canyon	LAD	0.03
EC01HH	Dosados Canyon	LAD	0.12
EC01HH	Dosados Canyon	LAD	0.07
EC01HH	Dosados Canyon	LAD	0.02
EC01HH	Dosados Canyon	LAD	0.05
EC01HH	Dosados Canyon	LAD	0.12
EC01HH	Dosados Canyon	LAD	0.1
EC01HH	Dosados Canyon	LAD	0.02
EC01HH	Dosados Canyon	LAD	0.1
EC01HH	Dosados Canyon	LAD	0.01
EC01HH	Dosados Canyon	LAD	0.04
EC01HH	Dosados Canyon	LAD	0.15
EC01HH	Dosados Canyon	LAD	0.05
EC01HH	Dosados Canyon	LAD	0.32
EC01HH	Dosados Canyon	LAD	0.32
EC01HH	Dosados Canyon	LAD	0.04
EC01HH	Dosados Canyon	LAD	0.03
EC01HH	Dosados Canyon	LAD	0.04
EC01HH	Dosados Canyon	LAD	0.23
EC01HH	Dosados Canyon	LAD	0.03
EC01HH	Dosados Canyon	LAD	0.01
EC01HH	Dosados Canyon	LAD	0.01
EC01HH	Dosados Canyon	LAD	0.23
EC01HH	Dosados Canyon	LAD	0.16
EC01HH	Dosados Canyon	LAD	0.12
EC01HH	Dosados Canyon	LAD	0.21
EC01HH	Dosados Canyon	LAD	0.12
EC01HH	Dosados Canyon	LAD	0.02
EC01HH	Dosados Canyon	LAD	0.02
EC01HH	Dosados Canyon	LAD	0.02
EC01HH	Dosados Canyon	LAD	0.13
EC01HH	Dosados Canyon	LAD	0.03
EC01HH	Dosados Canyon	LAD	0.12
EC01HH	Dosados Canyon	LAD	0.07
EC01HH	Dosados Canyon	LAD	0.23
EC01HH	Dosados Canyon	LAD	0.14

Appendix 15. Continued

Sample	Location	Element*	Pore Size (mm)
EC01HH	Dosados Canyon	LAD	0.01
EC01HH	Dosados Canyon	LAD	0.11
EC01HH	Dosados Canyon	LAD	0.04
EC01HH	Dosados Canyon	LAD	0.12
EC01HH	Dosados Canyon	LAD	0.12
EC01HH	Dosados Canyon	LAD	0.07
EC01HH	Dosados Canyon	LAD	0.17
EC01HH	Dosados Canyon	LAD	0.21
EC01HH	Dosados Canyon	LAD	0.2
EC01HH	Dosados Canyon	LAD	0.21
EC01HH	Dosados Canyon	LAD	0.02

*MLS = multilayer sill; SS = stepped sill; HAD = high-angle dikes; LAD = low-angle dikes.

	Outcrop	Characteristic	cs of Samples		Pe	ermeability C	haracteristic	s of Samples	**
Sample	Location	Element*	Internal Structure	Thickness (m)	<i>k</i> _{h1}	k _{h2}	<i>k</i> _{v1}	k _{v2}	<i>k</i> a
MC06B	Marca Canyon	MLS	Structureless	0.22	187	186	202	209	196
MC06C	Marca Canyon	MLS	Structureless	0.06	76	72	139	139	107
MC06D	Marca Canyon	MLS	Structureless	0.14	14	14	13	13	14
MC07B	Marca Canyon	MLS	Structureless	0.13	34	36	75	85	58
MC07C	Marca Canyon	MLS	Structureless	0.23	135	137	96	100	117
MC07D	Marca Canyon	MLS	Structureless	0.07	-	-	44	54	48
MC07E	Marca Canyon	MLS	Structureless	0.1	12	11	10	9	11
MC07G	Marca Canyon	MLS	Structureless	0.08	7	6	23	22	14
EC01F	Dosados Canyon	STS	Structureless	0.25	48	49	23	33	38
EC01R	Dosados Canyon	STS	Structureless	0.22	32	32	32	31	32
EC01T	Dosados Canyon	STS	Structureless	0.13	114	118	93	93	105
EC01W	Dosados Canyon	STS	Structureless	0.09	8	8	-	-	8
EC01CC	Dosados Canyon	STS	Structureless	0.42	53	53	52	52	53
EC01DD	Dosados Canyon	STS	Structureless	0.85	58	61	53	56	57
EC01FF	Dosados Canyon	STS	Structureless	0.21	53	53	59	60	56
EC02D	Escapardo Canyon	SS	Structureless	0.12	255	251	201	203	228
EC02F	Escapardo Canyon	SS	Structureless	0.58	432	432	-	-	432
EC02G	Escapardo Canyon	SS	Structureless	1.7	-	-	1498	1535	1517
EC02J	Escapardo Canyon	SS	Structureless	1.3	2038	2064	2234	2195	2133
EC02P	Escapardo Canyon	SS	Structureless	0.06	257	275	-	-	266
EC02Q	Escapardo Canyon	SS	Structureless	0.25	1669	1641	1021	996	1331
WT01U	West Tumey	MLS	Structureless	0.2	110	105	87	86	97
WT01L	West Turney	MLS	Laminae	0.2	_	_	89	86	88
MC08H	No Name Canyon	SS	Structureless	5	1475	1475	2079	2092	1780
mc05g	No Name Canyon	SS	Structureless	8	4556	4546	5236	5236	4894
ec01a (i)	Escapardo Canyon	SS	Laminae	1.7	3315	3315	2780	2780	3048
ec01a (ii)	Escapardo Canyon	SS	Laminae	1.7	1409	1409	2313	2313	1861
ec01b (i)	Escapardo Canyon	SS	Laminae	1.7	3236	3236	2335	2335	2786
ec01b (ii)	Escapardo Canyon	SS	Laminae	1.7	283	283	237	237	260
SCC01T	Rossetta Canyon	SS	Structureless	1	401	402	422	427	413
SCC01U	South Capita	MLS	Structureless	0.07	145	144	-	-	145
SWM03Y	Capita Canyon	MLS	Mud clast breccias	0.25	197	197	168	167	182
WT01R	West Turney	MLS	Stratified	0.08	10	10	6	5	8
MCTL03G	No Name Canyon	MLS	Mud clast breccias	0.08	1	1	1	1	1
SWM05D	Capita Canyon	MLS	Structureless	0.05	150	151	_	-	151
dc05e	Dosados Canyon	STS	Laminae	0.12	252	252	336	336	294
mc05a(i)	No Name Canyon	SS	Parallel laminae	0.1	48	48	24	24	36
mc05a(ii)	No Name Canyon	SS	Parallel laminae	0.1	48	48	24	24	36
wt02b(i)	West Tumey	SS	Laminae	0.1	391	298	188	283	290
wt02b(ii)	West Turney	SS	Laminae	0.1	391	298	188	283	290
wt02a	West Tumey	SS	Horizontal banding	0.1	102	105	116	114	109
EC02B	Escapardo Canyon	SS	Structureless	1.6	704	691	583	559	634
MC07P	Marca Canyon	MLS	Structureless	1	95	95	111	106	102
EC01G	Dosados Canyon	LAD	Structureless	0.21	157	155	202	203	179
EC01O(b)	Dosados Canyon	LAD	Structureless	11.7	6198	6429	6253	6340	6305
EC01MA	Dosados Canyon	LAD	Structureless	0.23	_	-	366	368	367
MCTL02R	No Name Canyon	LAD	Mud clast breccias	0.05	27	28	-	-	27
WT02B	West Tumey	LAD	Pipes	0.12	31	28	36	38	34
SWM03S	Capita Canyon	LAD	Margin laminae	0.1	17	17	-	-	17
EC02K	Escapardo Canyon	SS	Mud clast breccias	0.23	253	252	316	326	287
wt06b	West Turney	LAD	Pipes	0.5	11	11	15	15	13
wt06c	West Turney	LAD	Pipes	0.5	129	129	117	117	123
WT02C	West Tumey	LAD	Structureless	4	311	324	274	275	296
	a country		Sa actai CiCJJ		511	347	4 1 T	£1 J	2,00

Appendix 16. Location, Element, Injectite Thickness and Average Sabdstone Intrusion Permeability from Outcrop of the Panoche Giant Injection Complex

Appendix 16. Continued

Outcrop Characteristics of Samples Sample Location Element* Internal Structure		Pe	ermeability C	haracteristic	s of Samples	**			
Sample	Location	Element*	Internal Structure	Thickness (m)	<i>k</i> _{h1}	k _{h2}	<i>k</i> _{v1}	k _{v2}	<i>k</i> a
WT01K	West Tumey	LAD	Margin laminae	0.1	7	6	2	2	4
WT01M	West Turney	LAD	Margin laminae	0.05	64	66	45	47	56
SWM03L	Capita Canyon	LAD	Structureless	1	-	-	1179	1114	1147
EC01H	Dosados Canyon	LAD	Mud clast breccias	1.1	239	234	297	302	268
EC01L(B)	Dosados Canyon	LAD	Structureless	0.35	327	326	284	271	302
EC01GG	Dosados Canyon	LAD	Structureless	0.08	188	191	-	-	190
EC01HH	Dosados Canyon	LAD	Structureless	2.1	1634	1623	1688	1676	1655
dc05b	Dosados Canyon	LAD	Pipes	1.5	246	246	193	193	220
EC01V(B)	Dosados Canyon	LAD	Structureless	0.3	506	508	413	437	466
EC01II(C)	Dosados Canyon	LAD	Structureless	7.8	4948	4947	-	-	4948
EC01S	Dosados Canyon	LAD	Structureless	0.33	32	26	37	37	33
EC01Y	Dosados Canyon	LAD	Structureless	0.34	69	65	23	23	45
EC01AA	Dosados Canyon	LAD	Structureless	0.16	184	183	281	279	231
MCTL02J	No Name Canyon	LAD	Structureless	0.4	400	395	370	369	384
SCC01E	Rossetta Canyon	LAD	Structureless	0.15	164	155	143	134	149

*MLS = multilayer sill; STS = staggered sill; SS = stepped sill; LAD = low-angle dikes. ** k_{h1} = first horizontal-permeability measurement; k_{h2} = second horizontal-permeability measurement; k_{v1} = first vertical-permeability measurement; k_{v2} = second vertical-permeability measurement; k_{a} = average permeability.